#### SCIENCE BASED TARGETS FOR LAND VERSION 0.3



LAND





The user must ensure that the following citation is used in any publication or analysis involving the SBTN methods in any derived form or format:

#### Science Based Targets Network (2023). Step 3: Measure, Set, Disclose: LAND (Version 0.3)

All references, data, and tools should be cited according to their respective terms and conditions.

This guidance is intended for use to assist companies in preparing to set science-based targets for nature and is provided in accordance with the Creative Commons Attribution-Non Commercial 4.0 International license ("CC BY-NC"), the full text of which is available at https://creativecommons.org/licenses/by-nc/4.o/legalcode.

The SBTN, a sponsored project of Rockefeller Philanthropy Advisors, provides the guidance documents "as is" without warranty of any kind, including but not limited to the implied warranties of title, noninfringement, merchantability, or fitness for a particular purpose. SBTN disclaims all liability with respect to the misuse, loss, modification, or unavailability of the guidance documents or of any content. SBTN does not warrant that the guidance documents will meet your requirements; that the guidance documents will be uninterrupted, timely, secure, or error-free; that the information is accurate, complete, reliable, or correct; that any defects or errors will be corrected; or that the guidance documents are free of viruses or other harmful components. SBTN makes no representation that the guidance documents are appropriate or will be available for use at all times or locations. Access to the guidance documents from territories where their use is illegal is prohibited.

#### PILOT VERSION

#### DISCLAIMER

Please keep the following disclaimers in mind as you view this content.

- i. The scope of this guidance is confined to SBTN Step 3: Measure, Set, and Disclose of the five-step SBTN Framework. Step 4: Act and Step 5: Track will be addressed in later versions of SBTN's guidance.
- ii. This is guidance to direct *voluntary* corporate actions in line with company commitments to science-based targets for nature and is not a regulatory framework.
- iii. Companies outside the Initial Target Validation Group are not able to set science-based targets for land using this method until 2024 when the pilot phase of Version 0.3 is complete and the methodology refined and released, at which point SBTN will release "science-based targets for land, version 1.0". SBTN will not recognize claims, public statements, or any targets coming from the use of this guidance outside the Initial Target Validation Group.
- iv. The guidance document is written in technical language; the primary audience of this document should have the technical knowledge necessary to engage with this content. A more corporate-friendly version of this guidance will be published later in 2023.

# **Acknowledgments**

This guidance was developed by the Science Based Targets Network's Land Hub as a contribution to the Science Based Targets Network (SBTN), which aims to transform economic systems and protect the global commons—our air, water, land, biodiversity, and ocean. SBTN unites experts from more than 80 NGOs, business associations and consultancies to collectively define what is necessary to do "enough" to stay within Earth's limits and meet society's needs.

Within SBTN, the Land Hub is a collaboration between World Wildlife Fund (WWF), Conservation International (CI), The Nature Conservancy (TNC), World Resources Institute (WRI), and Food and Land Use Coalition (FOLU). The objective of the SBTN Land Hub is to develop and promote a methodology that will allow companies to set, track, and measure progress on quantifiable targets that are representative of the progress required in land systems to sustain nature and people. The Land Hub is responsible for developing the technical content of these targets for inclusion as part of SBTN's multi-stakeholder, multi-year initiative to provide companies with comprehensive science-based targets for nature.

This guidance is primarily funded by the in-kind contributions of the core organizations that comprise the SBTN Land Hub and the organizations with which we collaborated on this work. In addition, Rockefeller Philanthropy Advisors (RPA) and SBTN provided funding to support the Food and Land Use Coalition/Systemiq. The development of Land targets is also funded in part by the Gordon and Betty Moore Foundation, Norway's International Climate and Forest Initiative, and Robert Bosch Stiftung.

As a core partner of FOLU, the Land Hub engaged Systemiq as our primary consultant partner to collaborate and lead the development of this version. We would like to acknowledge the outstanding support of Systemiq as an organization, specifically including Marco Daldoss Pirri, Alessandro Passaro, and Scarlett Benson.

For this guidance, we received invaluable insights and deep technical review from the following NGOs and other experts on biodiversity and land, including: Conservation International (Dr. Alex Zvoleff, Dr. Jordan E. Rogan, Susan Mathew); Science Based Target Network (Dr. Varsha Vijay, Samantha McCraine, Oscar Sabag); The Nature Conservancy; World Resources Institute (Timothy Searchinger, Jessica Zionts, Clara Cho); The Biodiversity Consultancy (Leon Bennun, Katie Fensome, Graham Prescott, Malcolm Starkey); United Nations Environment Programme World Conservation Monitoring Centre (UNEP-WCMC); and World Wildlife Fund. Finally, Elise Mazur, Michelle Sims, Liz Goldman, Martina Schneider, and Fred Stolle from WRI's Land and Carbon Lab facilitated the technical development of the SBTN Natural Lands Map and its technical documentation in collaboration with World Wildlife Fund and FOLU/Systemiq.

We also convened experts from the following organizations in support of the technical development of these methods: The Accountability Framework Initiative (Rainforest Alliance: Leah Samburg); ISEAL (Patrick Mallet); Tropical Forest Alliance (Leony Aurora); CDP (Norma Pedroza, David Kosciulek); Rainforest Alliance (Marie Valee); Proforest (Target 1: Jane Lino, Target 3: Tharic Galuchi, Mike Senior, Veronique Bovee). We are grateful for their time and insights.

Throughout the development and consultation process we received active input from a broad range of stakeholders. These dedicated experts from industry, academia, and NGOs provided detailed input during the planning phase and on various drafts of the guidance and tools. An internal consultation took place in December 2022 and January 2023 followed by a public consultation in February and March 2023 to acquire a wider range of input on key methodological choices from all stakeholders. We are grateful for all the contributions of time and expertise to improve this version of the Land science-based targets. We would specifically like to acknowledge the support of the SBTN Land Hub's Critical Perspectives Review Committee, chaired by Dr. Adriana Molina Garzon; the expert technical review of the methods from the Expert Review Panel including Dr. Samuel Partey (UNESCO), Dr. Ariane de Bremond (Future Earth Programme), and Dr. Gwen Icacona and Dr. Leah Gerber (Arizona State University); and the support of Jess McGlyn and Sarah Bausmith and the SBTN Corporate Engagement Program members who represent companies from most major sectors.

Finally, we would like to acknowledge the leadership of SBTN's Executive Director, Erin Billman, The SBTN Council, and the guidance and support of the Network Hub's Technical Team under the direction of Dr. Varsha Vijay, including Technical Coordinator Samantha McCraine, Oscar Sabag, Erin O'Grady, Jess McGlyn, Arabella Stickels, Sarah Bausmith, and Paola Delgado, as well as the program support team to the Network Hub from Boston Consulting Group including Belinda Hu, Vincent Lequin, Lucyann Murray, Emma Pearson, Adrien Portafaix, and Hubert Remillard.

#### Primary authors:

Marco Daldoss Pirri, Craig R. Beatty, Alessandro Passaro, Richard Waite, Leah Samberg, Scarlett Benson, Amelia Meyer, and Martha Stevenson.

### **Foreword**

Land underpins human and nonhuman life through the provision of habitats and ecosystem services such as climate regulation, oxygen production, water filtration, fibre, and food production. It is one of our most precious resources and yet population growth and rising consumption are placing it under increasing pressure, weakening both human and planetary health. In the last six decades alone, we have converted almost a third of the global land area for crop and livestock production, forestry and other human land uses such as mining and infrastructure.

How we use land is not only unsustainable, but also inefficient and unequal. Approximately one third of land is degraded to some extent, meaning that it is depleted of natural resources such as soil fertility, water, and biodiversity. Land degradation has significant economic costs and undermines food security across the world. The European Commission estimates that soil erosion costs European countries €1.25 billion agricultural productivity loss and €155 million in the gross domestic product (GDP) loss each year.

The transformation of land systems is a pre-requisite for addressing the climate and nature crises and delivering on the Sustainable Development Goals. And yet the scale of the challenge is immense. We must prevent any further destruction of natural ecosystems. We must free up hundreds of millions of hectares of land so that it can be restored to a natural state. And we must do this all while supporting the needs of a growing population, notably, human ensuring access to affordable and nutritious food.

On the face of it there is a trade-off. How can we possibly produce more food, on less land without unsustainable forms of agricultural intensification (such as overuse of fertilizers and chemical inputs) that further degrade land and reduce its productivity in the long-term?

Science tells us that it is both possible and necessary. We do not have a choice between protecting the environment or human wellbeing. The two can and must

go together. This means changing how we produce and how we consume natural resources to deliver human needs. It means investing in innovation supporting the transition towards practices productive that regenerate rather than deplete land. It means shifting towards healthier, more sustainable and less landintensive diets. And it means reducing food loss and waste across value chains and developing systems and infrastructure for more circular use of natural resources. We cannot achieve this without urgent deployment of the full toolkit of measures.

my time as European Commissioner for Environment, I championed the package on the Circular Economy. It was and remains my strong belief that by changing the way we produce and consume, and by delivering human needs in the energy and most resource efficient way, we can build our resilience and competitiveness in the global economy and can thereby promote wellbeing and create jobs.

In my current role as the Co-Chair of the International Resource Panel, I lead a scientific panel of experts that aims to help nations use natural resources sustainably without compromising human wellbeing and prosperity. Land is where the limits are most obvious and visible, best summarised by Mark Twain "Buy saying, land, they're not making anymore". The mission of the Science Based Targets Network is therefore close to my heart. The Science Based Targets Network's first set of Land targets represent a for corporate forward accountability and action on nature. The three land targets get to the heart of the challenge that we face and provide a north star for leading companies as they embark upon this transformation journey.

Given the inherent complexity of land-use decision making and management, the diversity of stakeholders and the immensely high stakes, it is critical that the transformation of land systems is underpinned by social and environmental safeguards and

strong global, national, and local governance. Corporate voluntary action on nature must not be seen as a replacement for policy action and I therefore urge companies setting science-based targets for land to complement action on the ground with a progressive approach to advocacy in support of nature-positive policy.

We need to find new ways of doing things, to think outside the box, and promote innovation at all levels; to do this we need the broadest collective of stakeholders to come together for the common cause. We need to ensure our policies and regulations enable and encourage innovative change, removing any entrenched barriers. This is no easy task, and the scale of the challenge calls for an abundance of courage, humility, innovation, and leadership. I look forward to learning from the leading companies embarking on the piloting of these first methods they will have valuable insights for us all, corporates, land managers, academics, and policymakers alike. The future will be green or there will be no future at all.



Janez Potočnik, <u>Co-Chair</u> of the International Resource Panel and Former European Commissioner for Environment, Oceans and Fisheries.

# **Executive Summary**

This version of SBTN's Step 3 Land guidance will allow a selected group of companies to pilot Science Based Targets for Land and to align their commitments to nature with the necessary speed and scale of action as determined by science. Land use and land use change continues to be one of the most persistent threats to nature and climate. It undermines land's contributions to people, business, economies, and societies.

The targets set forth here are the next step in voluntary corporate accountability for impacts and dependencies on land and represent the SBTN collaborative partnership, which spans business, industry associations, academia, research institutes, intergovernmental organizations, non-governmental organizations, and the breadth of diverse views and perspectives represented by these groups.

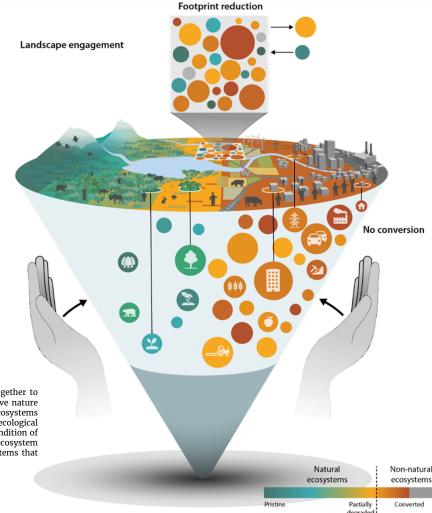
The three land targets work together to:

- avoid the loss of nature in land systems by addressing land conversion and the main driver of biodiversity loss in land.
- reduce the production pressure of large agricultural areas whose expansion and ongoing impact has far exceeded the resilient capacity of the natural ecosystems on which these human systems rely.
- Cast company actions into landscape contexts that will improve the ecological and social conditions of the landscapes in which companies operate and/or from whence they source.

#### THE LAND TARGETS ARE

applicable to any company that determines that they have material impacts on the main pressures to nature through land from a company's operations or supply chain. Within Land systems the targets are used to operationalize and define a consistent path for companies that will align their commitments and actions with what nature needs:

- Target 1: No Conversion of Natural Ecosystems Avoids one of the primary drivers of biodiversity loss and source of GHG emissions.
- Target 2: Land Footprint Reduction Reduces one of the most globally persistent and highly degrading processes that impacts biodiversity, climate and land.
- Target 3: Landscape Engagement puts company action and effort within the context of collaborative stakeholder groups at the landscape scale to regenerate working lands, restore degraded or converted ecosystems, and transform the ways that they act in, and source from, landscapes.



ES Figure 1: The land targets are designed to work together to incentivize the most important actions needed to achieve nature goals in land systems: halting conversion of natural ecosystems (Target 1), freeing up agricultural land for increased ecological productivity (Target 2), and improving the ecological condition of landscapes, including working lands, to enhance ecosystem structure, composition, and function and the social systems that depend on such landscapes (Target 3).

#### THE LAND TARGETS ARE NOT

Nature does not have a recognized and functional global assessment framework, such as the Greenhouse Gas Protocol. Assessing company impacts on land and determining quantifiable targets for land systems and biodiversity is a scientific pursuit that is relatively new and still dynamic. Ultimately, the SBTN Land Hub will provide spatially explicit, place-based thresholds for what nature needs in different places. This science will be the backbone of the next version of Science Based Targets for Land.

In developing the current targets, the organizations that represent the SBTN Land Hub (World Wildlife Fund, Conservation International, World Resources Institute, and The Nature Conservancy, and the Food and Land Use Coalition) have balanced the ambition of science-based targets for nature, the availability of science to support land targets, and the feasibility of companies to comply with target requirements across all sectors.

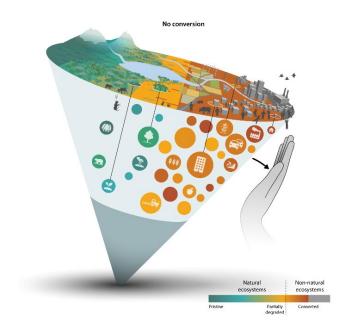
This has required a reliance on several ongoing corporate sustainability initiatives including the long-standing work on deforestation and conversion free commodities through the Accountability Framework Initiative as well as corporate commitments to emissions reductions under the Science Based Targets Initiative for Climate, both of which root the SBTN Land targets in ongoing work within companies.

However, Land targets, as a voluntary corporate initiative may accelerate the ambition of these processes both by elevating nature to pair with corporate climate objectives and uniting company actions across multiple landscapes, communities, and natural realms.

#### SETTING LAND TARGETS

In assessing their materiality to the pressures on land, companies that identify terrestrial ecosystem use or change OR soil pollution as material during their SBTN STEP 1 assessment must set Land targets. The conditions around which of the three land targets must be set and the required target dates will depend on the unique qualities and composition of each company. Generally, it is expected that companies work on all targets for which they are responsible simultaneously,

though target dates may differ among or within the three targets.

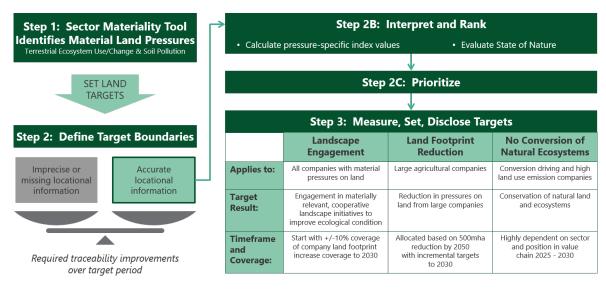


ES Figure 2 demonstrates the aim of the SBTN Land No Conversion of Natural Ecosystems Target to stabilize landscapes.

Regardless of whether a company identifies one or both terrestrial ecosystem use or change OR soil pollution, the Landscape Engagement target will apply. In either case a company will need to follow the target guidance for how to engage and contribute to 1-2 materially relevant landscape initiatives that cover an estimated 10% of their land footprint in the first 1-2 years.

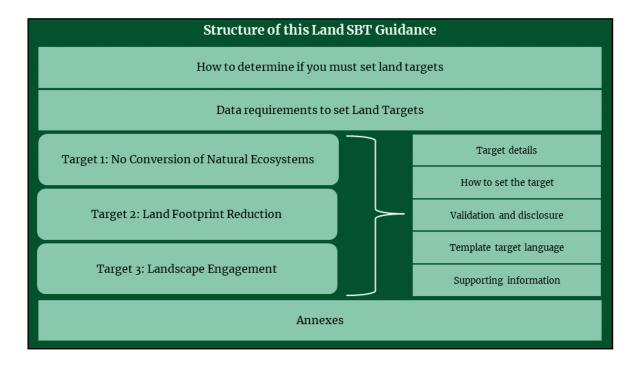
The Land Footprint Reduction target applies only to large agricultural companies at this stage – primarily due to data constraints, but also due to their outsized impact on nature. It asks companies to reduce their absolute land footprint or intensity of existing footprint in line with the global estimated agricultural land reduction that is required to meet global nature, climate and sustainable development goals, totalling 500 million hectares by 2050.

The No Conversion of Natural Ecosystems Target includes the greatest diversity of potential options for a Land target due to the differentiation of the target based on value chain position, the sourcing of global or regional conversion–driving commodities, and the geographic origin of the commodities.



#### HOW TO USE THIS DOCUMENT

This guidance is structured to present the Land targets and the conditions and data requirements around setting them upfront. It prioritizes the details that will be most relevant for companies looking to understand the target requirements, data needs, and key exceptions. Readers who are interested in more detail and rationale around the targets can find this information in the target-specific annexes, associated technical documents, and <a href="mailto:supplementary materials">supplementary materials</a> listed throughout this guidance.



### Contents

Glossary	y of terms and acronyms	11
About th	iis guidance	17
Introdu	ction	
i.	How to determine if your company must set Land targets	21
Но	$\emph{w}$ to determine if your company must set Target 1: No Conversion of Natural Ecosystems .	24
Ho	w to determine if your company must set Target 2: Land Footprint Reduction	26
Но	w to determine if your company must set Target 3: Landscape Engagement	27
ii.	Data requirements to set Land targets	28
Tar	get 1: No Conversion of Natural Ecosystems	28
Tar	get 2: Land Footprint Reduction	29
Tar	get 3: Landscape Engagement	29
Target 1	: No Conversion of Natural Ecosystems	31
1.1.	Details of No Conversion of Natural Ecosystems target	
1.2.	How to set a No Conversion of Natural Ecosystems target	
1.2.1.	Using the SBTN Natural Lands Map	
1.2.2.	Core Natural Lands	
1.3.	Accounting for conversion of natural ecosystems	42
1.3.1.	Land Use Change – Scale	
1.3.2.	Land Use Change – at production unit level	
1.3.3.	Land Use Change – at sourcing area level	44
1.3.4.	How to assess compliance with target requirements	44
1.4.	Target validation and disclosure	45
1.5.	Template statement for No Conversion of Natural Ecosystems target	46
1.6.	Why is the No Conversion target needed?	47
Target 2	: Land Footprint Reduction	48
2.1.	What is the Land Footprint Reduction target?	
2.2.	How to set a Land Footprint Reduction target	
2.2.1.	Calculate baseline agricultural land footprint	
2.2.2.	Select a method for the allocation of Land Footprint Reduction	
2.2.3.	Calculate the Land Footprint Reduction Target	
2.3.	Target validation and disclosure	
2.4.	Template statement for Land Footprint Reduction targets	
2.5.	Why is the Land Footprint Reduction target needed?	
	-	

3. T	arget 3: Landscape Engagement	55
3.1.	What is a Landscape Engagement target?	56
3.2.	How to set a Landscape Engagement target	58
3.2.1	. Selection of material landscapes – two approaches	58
3.2.2	2. Screening of landscape readiness – Maturity Matrix	60
3.2.3	3. Criteria for validated landscape initiatives	63
3.2.	4. Establishing and improving landscape initiatives	63
3.2.5	5. Relationship with other land, climate and freshwater targets	64
3.3.	Target validation and disclosure	65
3.3.1	. List of potential metrics – baselining for ecological and social conditions	65
3.4.	Template statement for Landscape Engagement targets	67
	XES	
ANN	NEX 1: No Conversion of Natural Ecosystems	69
a.	Conversion-driving commodities list	69
b.	First point of aggregation	73
c.	Accounting for land use change	74
d.	How to consult the SBTN Natural Lands Map	77
ANN	IEX 2: Land Footprint Reduction	78
a.	The relative merit of absolute versus intensity approaches	78
b.	Managing trade-offs and unintended consequences	81
ANN	NEX 3: Mapping of incentivized response options	86

Table 1: Science-based targets (SBTs) for land	19
Table 2: Pressure categories covered by SBTs for nature, from SBTN Step 1	21
Table 3: Sector target-setting requirements for Land SBTs	22
Table 4: Value chain definitions	28
Table 5: Version 0.3 SBT for land, specific data requirements	
Table 6: No-conversion targets: stages of the value chain and their defined target dates	33
Table 7: Examples of ecosystem types	
Table 8: Appropriate measures of land-use change and associated emissions	43
Table 9: No Conversion of Natural Ecosystems: target-setting guidance	45
Table 10: Amount of conversion of global ecosystems	47
Table 11: Absolute and intensity approaches to Land Footprint Reduction	
Table 12: Formula for calculating the Land Footprint Reduction target	52
Table 13: Two approaches for selecting material landscapes	58
Table 14: Landscape and jurisdictional maturity matrix	62
Table 15: List of potential metrics for ecological and social conditions	66
Table 16: Global land conversion-driving commodities that are relevant across biomes	69
Table 17: Regional land conversion-driving commodities	70
Table 18: STBN's suggestion for first point of aggregation	73
Table 19: GHGP approaches to allocation of land use change at the level of a sourcing area	75
Table 20: Characteristics of the absolute reduction approach	79
Table 21: Characteristics of the intensity reduction approach	
Table 22: Considerations for choosing denominator for intensity target	80
Table 23: Considerations regarding absolute vs. intensity targets for land footprint reduction	81
Table 24: Response options incentivized by Land Footprint Reduction targets	
Table 25: Potential trade-offs with other response options	
Table 26: Mapping of incentivized response options	87
Figure 1: No Conversion of Natural Ecosystems target-setting requirement decision tree	24
Figure 2: Land Footprint Reduction target-setting requirement decision tree	27
Figure 3: Landscape Engagement target-setting requirement decision tree	
Figure 4: Land-cover classes of the SBTN Natural Lands Map	
Figure 5: Natural Lands Map	38
Figure 6: Delineation of the areas representing core natural lands	
Figure 7: Components of Agricultural Land in FAOSTAT	
Figure 8: Summary of key criteria of landscape initiatives - adapted from CDP	61
Figure 9: SBTi's allocation approaches (adapted from SBTi)	78
Figure 10: SBTN Method for Absolute Land Footprint Reduction	79
Box 1: SBTN biodiversity target-setting methods	
Box 2: Overlaps and differences between SBTi FLAG and SBTN Land methods	
Box 3: Adherence to IFC PS6 as part of a No Conversion of Natural Ecosystem target	25
Box 4: Note for statistical data for Land Footprint Reduction	29
Box 5: Defining cut-off dates and target dates	32
Box 6: Information on traceability from the latest AFJ guidance	42
Box 7: Formulation of No Conversion of Natural Ecosystems target	46
Box 8: Formulation of Land Footprint Reduction target.	<u>5</u> 3
Box 9: Example for selection of landscapes using approach 1	60
Box 10: Formulation of No Conversion of Landscape Engagement target	67
Box 11: Comparison with cut-off dates for land-use change (LUC) emissions accounting Box 12: Land sparing and land sharing	

# Glossary of terms and acronyms

AFi

Accountability Framework initiative.

#### Agricultural land

Cropland and land under permanent meadows and pastures.

#### Allocation

Assignment of a given company's portion of effort toward issue/impact mitigation.

Avoid

Prevent impact happening in the first place, eliminate impact entirely.

#### AR3T/ARRRT

SBTN's Action Framework is named AR $^3$ T because it covers actions to <u>a</u>void future impacts, <u>r</u>educe current impacts, <u>r</u>egenerate and <u>r</u>estore ecosystems, and <u>t</u>ransform the systems in which companies are embedded.

#### Bare land

Areas with exposed rock, soil, or sand with less than 10% vegetated cover.

#### **Baseline**

Value of impacts (on nature) or state (of nature) against which an actor's targets are assessed, in a particular previous year.

#### **Biodiversity**

The variability among living organisms from all sources, including, inter alia, terrestrial, marine, and other aquatic ecosystems and the ecological complexes of which they are part; this includes diversity within species, between species, and of ecosystems. (Convention on Biological Diversity (1992), Article 2)

**CBD** 

Convention on Biological Diversity.

**CGF** 

Consumer Goods Forum.

#### Composition of an ecosystem

This refers to the biotic constitution of ecosystems—the pattern of the makeup of species communities and the interactions between them. It refers to the identity and variety of life.

#### Conversion

A change of a natural ecosystem to another land use or profound change in a natural ecosystem's species composition, structure, or function. Deforestation is one form of conversion (conversion of natural forests). Conversion includes severe degradation or the introduction of management practices that result in substantial and sustained change in the ecosystem's former species composition, structure, or function. Change to natural ecosystems that meets this definition is considered to be conversion regardless of whether or not it is legal.

#### **Core Natural Lands**

Places with acknowledged ecological importance that require immediate action to prevent conversion due to:

- Existing legislation and/or initiatives, which include commitments to deforestation and conversion-free commodities.
- Extinction/collapse risk, irreplaceability, or natural uniqueness.
- Maintaining natural ecosystem contiguity or intactness.
- The provision of critical natural assets or contributions to people.

#### Cut-off dates

The cut-off date provides a baseline for the target. After this date, any conversion of natural ecosystems on a given site renders the materials produced on that site non-compliant with a no-conversion target.

#### Degradation

Changes within a natural ecosystem that significantly and negatively affect its species composition, structure, and/or function and reduce the ecosystem's capacity to supply products, support biodiversity, and/or deliver ecosystem services. Degradation may be considered conversion if it is large-scale and progressive or enduring; alters ecosystem composition, structure, and function to the extent that regeneration to a previous state is unlikely; or leads to a change in land use (e.g., to agriculture or other use that is not a natural forest or other natural ecosystem). (Accountability Framework Initiative)

#### **Direct operations**

All activities and sites (e.g., buildings, farms, mines, retail stores) over which the enterprise has operational or financial control. This includes majority-owned subsidiaries.

#### Downstream

This covers all activities that are linked to the sale of products and services produced by the company setting targets. This includes the use and re-use of the product and its end of life to include recovery, recycling, and final disposal.

#### **DPSIR Causal Framework**

Describes causal relationships in social-ecological systems between driver (D), pressure (P), state (S), impact (I) and response (R) indicators.

#### Ecological/habitat connectivity

The degree to which the landscape facilitates the movement of organisms (animals, plant reproductive structures, pollen, pollinators, spores, etc.) and other environmentally important resources (e.g., nutrients and moisture) between similar habitats. Connectivity is hampered by fragmentation. (IPBES 2019)

#### **Ecosystem**

A dynamic complex of plant, animal, and microorganism communities and the non-living environment interacting as a functional unit. Within this definition, the term "unit" relies on the identification of a distinct function as well as a "dynamic" grouping of biotic and abiotic factors. When using an ecosystem approach to conservation, the United Nations Convention on Biological Diversity (CBD) suggests an ecosystem can refer to any functioning unit, regardless of scale. Thus, the term is not necessarily synonymous with "biome" or "ecological zone" and is better determined by the problem that is being addressed.

#### **Ecosystem condition**

The quality of an ecosystem measured by its abiotic and biotic characteristics. Condition is assessed by an ecosystem's composition, structure, and function which, in turn, underpins the ecological integrity of the ecosystem, and supports its capacity to supply ecosystem services on an ongoing basis. (UN SEEA (2021) System of Environmental Economic Accounting - Ecosystem Accounting: Final Draft)

#### **Ecosystem function**

The flow of energy and materials through the biotic and abiotic components of an ecosystem. This includes many processes such as biomass production, trophic transfer through plants and animals, nutrient cycling, water dynamics, and heat transfer. (IPBES 2019)

#### **Ecosystem integrity**

Ecosystem integrity encompasses the full complexity of an ecosystem, including the physical, biological, and functional components, together with their interactions, and is measured against a "natural" (i.e., current potential) reference level. It is the extent to which the composition, structure, and function of an ecosystem fall within their natural range of variation.

#### Embedded or highly transformed commodities

Volumes of high-impact commodities that are integrated into complex products. In this case, companies do not purchase a commodity in its raw or processed forms, but they purchase a product that contains them

#### **FLAG**

The Forest, Land and Agriculture (FLAG) Guidance of the Science Based Targets initiative.

#### **FOLU**

Food and Land Use Coalition.

#### **Forests**

Land spanning more than 0.5 hectares with trees higher than 5 meters and a canopy cover of more than 10%, or trees able to reach these thresholds in situ. It does not include land that is predominantly under agricultural or other land use.

#### Free, Prior and Informed Consent (FPIC)

Free, Prior and Informed Consent (FPIC) is a specific right that pertains to Indigenous Peoples and is recognized in the United Nations Declaration on the Rights of Indigenous Peoples. FPIC is a mechanism that safeguards the individual and collective rights of indigenous and tribal peoples, including their land and resource rights and their right to self-determination. The minimum conditions that are required to secure consent include that it is "free" from all forms of coercion, undue influence, or pressure, that it is provided "prior" to a decision or action being taken that affects individual and collective human rights, and that it is offered on the basis that affected peoples are "informed" of their rights and the impacts of decisions or actions on those rights. FPIC is considered to be an ongoing process of negotiation, subject to an initial consent. To obtain FPIC, "consent" must be secured through an agreed process of good faith consultation and cooperation with indigenous and tribal peoples through their own representative institutions. The process should be grounded in a recognition that the indigenous or tribal peoples are customary landowners. FPIC is not only a question of process, but also of outcome, and is obtained when terms are fully respectful of land, resource, and other implicated rights. (UN Food and Agriculture Organization (2016): Free Prior and Informed Consent - An Indigenous Peoples' Right and a good practice for local communities)

**GBF** 

Final Kunming-Montreal Global Biodiversity Framework.

**GHGP** 

Greenhouse Gas Protocol.

Goal

In global (e.g., UN) sustainability framings, a high-level statement of ambition, including a time frame. Example: By 2030, ensure healthy lives and promote well-being for all at all ages (Sustainability Development Goal 3).

#### High-impact commodities

Raw and value-added materials used in economic activities that are known to have material links to the key drivers of biodiversity loss, resource depletion, and ecosystem degradation. Activities associated with high-impact commodities include: extraction of these commodities (e.g., mining, farming), clearing of lands for extraction, processing of commodities (into refined or value-added forms), manufacturing commodities into complex products (with additional inputs), distribution of commodities, and the procurement of commodities (in their raw, value added, or final form). For more information, please see SBTN Step 1 Guidance.

IFC

International Finance Corporation.

#### **Impacts**

These can be positive or negative contributions of a company or other actor toward the state of nature, including pollution of air, water, or soil; fragmentation or disruption of ecosystems and habitats for nonhuman species; and alteration of ecosystem processes.

#### Impacts on nature

A change in the state of nature, which may result in changes to the capacity of nature to provide value to business and society and/or instrumental, relational, and intrinsic value. (Taskforce on Nature-Related Financial Disclosures)

#### **Indicator**

A measurable entity related to a specific information need, such as the state of nature, change in a pressure, progress toward a target, or association between two or more variables. Example: Red List Index (SDG Target 15.5; Aichi Target 12).

ISIC

International Standard Industrial Classification of All Economic Activities.

#### Land cover

The observed physical and biological cover of Earth's land.

#### Land footprint/land occupation

A company's land footprint, known in life cycle assessment terms as "land occupation," is defined for the land footprint target as the amount of agricultural land required per year to produce the products produced or sourced by a company, and it is reported in hectares per year. For crops, land occupation is also referred to as "harvested area" in the Food and Agriculture Organization's data portal FAOSTAT.

Importantly, "land footprint" or "land occupation" for the purpose of target-setting related to Land science-based targets refers to "working lands" used to produce agricultural products in corporate supply chains—not necessarily all land owned or controlled by companies. Please note as well that "land footprint" and "land occupation" are referred to as *terrestrial ecosystem use* in the SBTN Technical Guidance for Steps 1 and 2. Terrestrial ecosystem use is one of the eight main environmental pressures that SBTN companies are required to assess in Step 1.

#### Land footprint intensity/land occupation intensity

Land footprint (or occupation) intensity is essentially the reciprocal of yield, referring to the amount of land needed to produce a given unit of product. The unit of product in the denominator of this calculation can vary (e.g., weight, kilocalories, protein).

#### Landscape

A socio-ecological system that consists of natural and/or human-modified ecosystems, and which is influenced by distinct ecological, historical, economic, and socio-cultural processes and activities. For the purpose of this guidance, the landscape is the area where a landscape approach is being implemented. In ideal cases, the landscape will have been defined through a broad stakeholder-led process in which a company may begin its participation. This may not always be the case for areas that are relevant for companies. In these cases, a more prescriptive approach to landscape identification may be required. Here it may be possible to utilize water basin boundaries identified through the SBTN Freshwater target methodology or through SBTN's Step 2: Prioritize process.

#### Landscape approach

Collaboration of stakeholders within a defined natural or social geography, such as watershed, biome, or company sourcing area. This approach seeks to reconcile competing social, economic, and environmental goals through "integrated landscape management"—a multi-stakeholder approach that builds consensus across different sectors with or without government entities.

<sup>&</sup>lt;sup>1</sup> Greenhouse Gas Protocol Land Sector and Removals Guidance, forthcoming.

#### Land use

All the arrangements, activities, and inputs undertaken in a certain land-cover type (a set of human actions) or the social and economic purposes for which land is managed (e.g., grazing, timber extraction, conservation).

#### Land use change

Land uses can change over time due to both natural and anthropogenic causes. Such changes can be represented by land use change categories (e.g., forest land converted to cropland). Where the land use category remains the same but the land use subcategory changes, for example conversion from a primary forest (natural forest) to a plantation forest (planted forest), this should be accounted for as land use change.

#### Materiality

Significance of an entity's environmental impact.

#### Measurement

The process of collecting data for baseline setting, monitoring, and reporting.

#### Monitoring

Tracking progress toward targets.

#### Natural ecosystem<sup>2</sup>

An ecosystem that substantially resembles—in terms of species composition, structure, and ecological function—what would be found in a given area in the absence of major human impacts. This includes human-managed ecosystems where much of the natural species composition, structure, and ecological function are present.

Natural ecosystems include:

- Largely "pristine" natural ecosystems that have not been subject to major human impacts in recent history;
- Regenerated natural ecosystems that were subject to major impacts in the past (for instance by
  agriculture, livestock raising, tree plantations, or intensive logging) but where the main causes of
  impact have ceased or greatly diminished and the ecosystem has attained species composition,
  structure, and ecological function similar to prior or other contemporary natural ecosystems;
- Managed natural ecosystems (including many ecosystems that could be referred to as "seminatural") where much of the ecosystem's composition, structure, and ecological function are present—this includes managed natural forests as well as native grasslands or rangelands that are, or have historically been, grazed by livestock;
- Natural ecosystems that have been partially degraded by anthropogenic or natural causes (e.g., harvesting, fire, climate change, invasive species, or others) but where the land has not been converted to another use and where much of the ecosystem's composition, structure, and ecological function remain present or are expected to regenerate naturally or by management for ecological restoration.

#### **Natural forests**

Natural forests possess many or most of the characteristics of a forest native to the given site, including species composition, structure, and ecological function.

#### Nature

All non-human living entities and their interaction with other living or non-living physical entities and processes (IPBES Global Assessment 2019³). This definition recognizes that interactions bind humans to nature, and its subcomponents (e.g., species, soils, rivers, nutrients), to one another. This definition also recognizes that air pollution, climate regulation, and carbon are part of "nature" more broadly—therefore, when we talk about acting for nature, we are talking about acting on issues related to climate change as well.

#### Nature's Contributions to People (NCPs—also known as "ecosystem services")

All the beneficial and detrimental contributions that we obtain from and with nature (IPBES Global Assessment: 26). In general NCPs are categorized as material NCPs (e.g., wild-harvested foods), regulating NCPs that govern biophysical processes (e.g., carbon storage, flood regulation), and non-material NCPs that provide cultural services.

In total, the different categories of NCP recognized by IPBES are: habitat creation and maintenance (NCP 1); pollination and dispersal of seeds and other propagules (NCP 2); regulation of air quality (NCP 3); regulation of climate (NCP 4); regulation of ocean acidification (NCP 5); regulation of freshwater quantity, location, and timing (NCP 6); regulation of freshwater and coastal water quality (NCP 7); formation, protection, and decontamination of soils and sediments (NCP 8); regulation of hazards and extreme events (NCP 9); regulation of detrimental organisms and biological processes (NCP 10); energy (NCP 11); food and feed (NCP 12); materials, companionship, and labor (NCP 13); medicinal, biochemical, and genetic resources (NCP 14); learning and inspiration (NCP 15); physical and psychological experiences (NCP 16); supporting identities (NCP 17); maintenance of options (NCP 18).

#### **Nature loss**

The loss and/or decline of the state of nature.

<sup>&</sup>lt;sup>2</sup> https://accountability-framework.org/the-framework/contents/definitions/

³ https://ipbes.net/global-assessment

#### Nature positive

A high-level goal and concept describing a future state of nature (e.g., biodiversity, nature's contributions to people) that is greater than the current state.

#### Pressures

A human activity that directly or indirectly degrades nature. Following IPBES, five key pressures contribute most to the loss of nature globally: land and sea use change; direct exploitation of organisms; climate change; pollution; and invasion of alien species. SBTN considers "direct exploitation" to include both biotic and abiotic resources, such as water use—we thus use the term "resource exploitation."

#### Primary data

Data collected specifically for the assessment being undertaken. Generally, primary data will be collected from site-level measurement on a specific issue area through the use of direct measurement (e.g., volume of freshwater used for irrigation each month).

#### Reduce

Minimize impacts, from a previous baseline value, without eliminating them entirely.

#### Regenerate.4

Actions designed within existing land uses to increase the biophysical function and/or ecological productivity of an ecosystem or its components, often with a focus on specific nature's contributions to people (e.g., on carbon sequestration, food production, and increased nitrogen and phosphorus retention in regenerative agriculture (adapted from FOLU, 2019.5).

#### Reporting

Preparing of a formal written document typically connected to desired objectives, outcomes, or outputs, such as those connected to targets and goals.

#### Restore.6

Initiate or accelerate the recovery of an ecosystem with respect to its health, integrity, and sustainability with a focus on permanent changes in state (adapted from the Society of Ecological Restoration?).

#### SBTi

Science Based Targets initiative.

#### Science-based targets

Measurable, actionable, and time-bound objectives, based on the best available science, that allow actors to align with Earth's limits and societal sustainability goals.

Data that was originally collected and published for another purpose or a different assessment, e.g., derived from modelled or proxy-level data.

#### **Short vegetation**

Areas of land with vegetation shorter than 5 meters, can include areas of land dominated by grass/shrubs.

#### Site(s)

Operational locations within a company's value chain/spheres of control and influence (including direct operations). Sites can include operations from any phase of a product's life cycle, from extractive operations (e.g., mines), material processing (e.g., mills), production facilities (e.g., factories), logistics facilities (e.g., warehouses), wholesale and retail (e.g., stores), and recycling/end of life (e.g., material recovery).

#### Stakeholder engagement

Stakeholder engagement involves interactive processes of engagement with relevant stakeholders, through, for example, meetings, hearings, or consultation proceedings. Effective stakeholder engagement is characterized by a two-way communication and depends on the good faith of the participants on both sides. (Taskforce on Nature-related Financial Disclosures)

#### Stakeholders

Stakeholders are persons or groups who are directly or indirectly affected by a project, as well as those who may have interests in a project and/or the ability to influence its outcome, either positively or negatively.

#### States

Unless otherwise specified, we use the term "state" to mean "state of nature" in three key categories: species (abundance and extinction risk), ecosystems (extent, integrity, and connectivity), and nature's contributions to people.

#### **State of Nature Indicators**

State of nature indicators describe the general conditions of nature in physical, chemical, or biological terms. These change in response to pressures. Throughout the target-setting methodology SBTN utilizes the DPSIR causal framework. Important state indicators in the SBTN methods include water availability, terrestrial ecosystem intactness, net primary productivity, soil organic carbon content, water quality, and ecosystem extent or connectivity.8.

<sup>4</sup> https://sciencebasedtargetsnetwork.org/wp-content/uploads/2020/09/SBTN-initial-guidance-for-business.pdf 5 https://www.foodandlandusecoalition.org/wp-content/uploads/2019/09/Regenerative-Agriculture-final.pdf 6 https://sciencebasedtargetsnetwork.org/wp-content/uploads/2020/09/SBTN-initial-guidance-for-business.pdf

<sup>7</sup> https://cdn.ymaws.com/www.ser.org/resource/resmgr/docs/standards\_2nd\_ed\_summary.pdf 8 Terminology note: While SBTN uses the term "state" in alignment with the DPSIR framework, other initiatives, such as TNFD and the Capitals Coalition, use the term "changes in natural capital" to describe these same factors within the causal chain of environmental change.

#### Structure of an ecosystem

This comprises the three-dimensional aspect of ecosystems—the biotic and abiotic elements that form the heterogeneous matrix supporting the composition and functioning. Structure is dependent on habitat area, intactness, and fragmentation.

#### **Target**

In global (e.g., UN) sustainability framings, a more specific quantitative objective, usually nested under a goal, with defined measurement and an associated indicator. Example: By 2020, pollution, including from excess nutrients, has been brought to levels that are not detrimental to ecosystem function and biodiversity (Aichi Target 8).

#### Target boundary

The corporate scope of the target, specific to each issue area. The target boundary may be defined in terms of the value chain aspect covered, as well as the specific locations, products, brands, etc., that will be in focus in a given time period.

#### Target dates

Target dates are the time by which companies must achieve their Land targets.

#### Threatened ecosystems

Ecosystems that are classified as threatened by the IUCN Red List of Ecosystems. This includes "Vulnerable," "Endangered," or "Critically Endangered" ecosystems. While Red List of Ecosystem assessments are not yet global in coverage, they provide an additional buffer against the conversion of threatened ecosystems for those areas that have been assessed.

#### **Transform**

Actions contributing to system-wide change, notably the drivers of nature loss, e.g., through technological, economic, institutional, and social factors and changes in underlying values and behaviors (adapted from the IPCC and IPBES 2019.9).

#### Threshold

Level of an environmental indicator representing attainment of the desired state of nature.

#### **Upstream**

This covers all activities associated with suppliers, e.g., production or cultivation, sourcing of commodities of goods, as well as transportation of commodities to manufacturing facilities.

#### Validation

An independent process involving expert review to ensure the target meets required criteria and methods of science-based targets.

#### Value chain

Production of 'economic value' along a series of activities, sites, and entities. The value chain can be divided into three 'segments' upstream, direct operations and downstream. Each of these segments involve places where economic activities managed or relied upon by the company occur. Most value chain frameworks cover a suite of activities starting with the raw materials and extending through end-of-life management, that (a) supply or add value to raw materials and intermediate products to produce final products for the marketplace and (b) are involved in the use and end-of-life management of these products.

#### Verification

An independent third-party confirmation of either or both of: (a) baseline values of a target indicator (e.g., a company's water or GHG inventory), and (b) progress made toward achieving the target.

#### Water

Surface water present 20% or more of the year, outside wetlands.

#### Wetlands

Transitional ecosystems with saturated soil that can be inundated by water either seasonally or permanently, and can be covered by short vegetation or trees.

#### Working lands

Human modified lands that can include farms, forests, rangelands, and infrastructure that are managed to provide goods and services for humanity.

#### WWF

World Wildlife Fund, or World Wide Fund for Nature.

#### Yield

This refers to intensity of production per unit of land area. It is defined as the amount of product produced in a year divided by the amount of land occupied by that product. For crops, it refers to the amount produced divided by the harvested area. For livestock products, it refers to the amount produced divided by the total area needed for livestock production (both to house the animals and to produce the cropand/or pasture-based animal feeds).

 $<sup>^9\,</sup>https://ipbes.net/sites/default/files/Initial\_scoping\_transformative\_change\_assessment\_EN.pdf$ 

# **About this guidance**

The Science Based Targets Network (SBTN) was established to develop methods for companies and cities to set integrated targets across all Earth systems—water, land, biodiversity, ocean, and climate—building on the progress of the Science Based Targets initiative (SBTi), which enables companies to set science-based climate mitigation targets.

This guidance document represents the first contribution of the individuals and representative organizations focused on land systems within SBTN (hereafter referred to as "SBTN Land"). The document forms part of SBTN's first release of Science–Based Targets for Nature—the first set of comprehensive nature targets that will raise the bar of corporate ambition on nature in line with the scientific evidence on what nature needs. By using the methods in this document, companies can prepare for adoption of more comprehensive and integrated targets to be published by SBTN in due course.

#### This document covers:

- Why the world needs Land targets
- Target approach and alignment with existing initiatives
- The process for setting Land targets
- Guidance on each Land target.

\_

<sup>&</sup>lt;sup>10</sup> SBTN Land Hub is led by World Wildlife Fund (WWF-US) and Conservation International (CI) and includes representatives from The Nature Conservancy (TNC), World Resources Institute (WRI), and the Food and Land Use Coalition (FOLU) through Systemiq.

# Introduction

The world is in the midst of a climate and nature emergency. Global mean temperatures are on track for an increase of more than 2.5°C—far above the defined "safer upper limit" of 1.5°C. 11.12 And at the same time, our society is witnessing what scientists describe as "the sixth mass extinction since the beginning of life on Earth". 13 with around half of the Earth's nature having been destroyed since the industrial revolution and most in less than half a century, along with the elimination of two thirds of global animal populations, including mammals, birds, fish, amphibians, and reptiles..14

The nature and climate crises are deeply intertwined in terms of:

- Common drivers: Human use now directly affects more than 70% of the global, ice-free land surface. 15 Land-use change and direct exploitation of resources on land are the main causes of human-induced loss of nature in all terrestrial regions globally. These pressures are precursors to each of the remaining drivers, including climate change, invasive alien species, and pollution. 16
- **Interactions (both positive and negative)**: Biodiverse soils sequester more carbon and healthy ecosystems support climate adaptation. At the same time, climate change itself is a primary driver of biodiversity loss with rising temperatures resulting in species and ecosystem redistributions and extinctions.
- Solutions: Avoiding the conversion of natural ecosystems and changing the way working lands are used, while protecting and restoring nature, can halt and reverse these damaging processes while delivering multiple wins for climate mitigation, adaptation, biodiversity, and people. 17

The importance of land and its use is supported by its inclusion as a key topic in nearly every major international global convention, assessment, and report, including those on biodiversity, desertification, climate, freshwater, and oceans.

#### **Introducing Land targets**

The aim of SBTN is to develop a methodology for science-based targets that will enable the corporate sector to align their own commitments to nature with the necessary speed and scale of action as determined by science. The first release of SBTN's Science-Based Targets for Nature—which covers land and freshwater systems—is an important step toward achieving this goal.

This document focuses on explaining the methodology to set SBTs for land. Throughout this document, the terms "Land SBTs" and "land targets" are also used to refer to the methodology.

Version 0.3 of the methodology for Land SBTs comprises three distinct targets, which are shown in Table 1. Companies should adopt these targets depending on the materiality of pressures generated by the company's activities, as well as the sector, size, and land footprint of the company (see section ii, "Data requirements to set Land targets").

Table 1: Science-based targets (SBTs) for land.

Science-Based Targets for Land*			
Target 1	No Conversion of Natural Ecosystems		
Target 2	Land Footprint Reduction		
Target 3	Landscape Engagement		

\*SBTN Land has complemented the three Land targets with a requirement for Forest, Land and Agriculture (FLAG) companies to set a sister target on land greenhouse gas (GHG) emissions following the SBTi FLAG methodology requirements (note: for companies required to set climate targets as per FLAG's guidance).

The land targets are designed to work together to incentivize the most important actions needed to achieve nature goals in land systems: halting conversion of natural ecosystems (Target 1), freeing up agricultural land for increased ecological productivity (Target 2), and improving the ecological condition of landscapes, including working lands, to enhance ecosystem structure, composition, and function and the social systems that depend on such landscapes (Target 3). As such, this methodology lays out not only how to set targets – what parts of the business to manage, what metrics to use, and what changes need to be seen over what time periods – this methodology also provides

https://www.unep.org/emissions-gap-report-2020
 https://www.ipcc.ch/site/assets/uploads/sites/2/2019/06/SR15\_Full\_Report\_High\_Res.pdf
 Ceballos, G., Ehrlich, P. and Dirzo, R. 2017. 'Population losses and the sixth mass extinction' Proceedings of the National Academy of Sciences Jul 2017, 114 (30) E6089-E6096; DOI:10.1073/pnas.1704949114))

<sup>2017, 114 (30)</sup> E6089-E6096; DOI:10.1073/pnas.1704.94.9114.))

https://www.wwf.fr/sites/default/files/doc-2020-09/20200910\_Rapport\_Living-Planet-Report-2020\_ENGLISH\_WWF-min.pdf

FIPCC, 2019: Summary for Policymakers. In: Climate Change and Land: an IPCC special report on climate change, desertification, land degradation, sustainable land management, food security, and greenhouse gas fluxes in terrestrial ecosystems [P.R. Shukla, J. Skea, E. Calvo Buendia, V. Masson-Delmotte, H.- O. Pörtner, D. C. Roberts, P. Zhai, R. Slade, S. Connors, R. van Diemen, M. Ferrat, E. Haughey, S. Luz, S. Neogi, M. Pathak, J. Petzold, J. Portugal Pereira, P. Vyas, E. Huntley, K. Kissick, M. Belkacemi, J. Malley, (eds.)]. https://doi.org/10.1017/9781009157988.001

Jaureguiberry, P., Titeux, N., Wiemers, M., Bowler, D. E., Coscieme, L., Golden, A. S., ... & Purvis, A. (2022). The direct drivers of recent global anthropograpic biodiversity less. Science Advances (8 (5)) ashprops?

anthropogenic biodiversity loss. Science Advances, 8(45), eabm9982.

7 Vijay, V., Fisher, J. R., & Armsworth, P. R. (2022). Co-benefits for terrestrial biodiversity and ecosystem services available from contrasting land protection policies in the contiguous United States. Conservation Letters, 15(5), e12907.

companies with prescriptive guidance at a high level on *how* to contribute toward enhancement and protection of land and terrestrial biodiversity.

In particular, the Landscape Engagement target (Target 3) works to ensure that companies appropriately balance the need to use land more efficiently while avoiding unsustainable forms of agricultural intensification (e.g., overuse of fertilizers and chemical inputs, irrigation practices that deplete freshwater resources) and building resilience through the restoration of ecosystems and within working lands. It also provides a vehicle to guide the implementation of the other two land targets through landscape level engagement.

The three land targets have been developed according to their capacity to address the following criteria:

- Maximum coverage of pressures that are responsible for most companies' impacts on land.
- Availability of quantifiable and measurable metrics that can be feasibly impacted by company activities to make progress against the target.
- Alignment with active and relevant corporate sustainability standards and initiatives.
- Ability to incentivize action across SBTN's AR3T mitigation hierarchy.

The targets are built with the information and data that are currently available. They allow companies to set targets today that will enable quantifiable contributions at the company and landscape level. They are designed to increase the clarity, ambition, and/or scope of existing initiatives that, despite intent, have not yet led to the transformational changes required to address climate change and nature loss at a global scale.

These targets complement climate science-based targets by addressing many of the impacts that climate targets cannot, incentivizing actions related to wider, non-GHG impacts on land. The broader set of actions these methods incentivize include the reduction and treatment of pollution and effluents, reduced pesticide use, erosion control, and other actions that promote biodiversity and ecosystem integrity that may not be captured by corporate actions that prioritize carbon sequestration.

Critically, these methods expand the focus beyond forests to include all natural, terrestrial ecosystems (e.g., grasslands, wetlands, shrublands) especially as they relate to the working lands (e.g., cropland, rangeland, pasture, managed forest) that facilitate the production of goods used by companies and consumers.

Moreover, while firmly rooted in directing companies to assess, avoid, or mitigate their impacts on nature, Land targets will go further by incentivizing companies to deliver on regenerative, restorative, and transformative actions in collaboration with multiple stakeholders at the landscape scale—including actions that underpin broader issues of sustainable development and are in line with a nature-positive future.

This beta version of the land methods is being released to enable such action at scale from companies. The world cannot wait for the changes called for in these methods. However, companies should note that SBTN will ultimately revise version 1.0 of the SBT Land methods during 2023 and 2024 as land system science and methods for accounting for impacts and dependencies on nature progress. The ambition of the SBTN Land Hub is for the next version of Land targets to reflect what nature needs at a place-based level, based on regionally defined and spatially explicit thresholds. Version 2.0 will also cover a broader range of material land indicators.

Box 1: SBTN biodiversity target-setting methods

#### SBTN is committed to developing more complete biodiversity coverage in the next release of

target-setting methods. This includes addressing pressures on biodiversity not currently included in the Step 3 methods for land and freshwater as well as the inclusion of other biodiversity target indicators to more comprehensively address dimensions of biodiversity loss. The targets proposed in this document explicitly consider biodiversity themselves (including through prioritizing actions on science-based targets in locations where they will have the most impact on mitigating biodiversity loss in line with Steps 1 and 2) and demonstrate alignment with goals and targets outlined in the Convention on Biological Diversity (see <a href="supplementary material">supplementary material</a>).

Following the final revision of this beta version and the launch of version 1.0 of Land targets, the SBTN Biodiversity Hub will complete a detailed analysis and roadmap to better understand and document the capacity of existing methods to adequately address the main drivers of biodiversity loss. It is anticipated that this will be published shortly after the first release of the SBTN targets. In addition to formalizing SBTN's forthcoming and more comprehensive biodiversity–specific target–setting methods, the report will also include additional guidance on how companies may optimize biodiversity outcomes when implementing the existing land and freshwater targets.

Companies can be confident that there will be consistency between the first land targets (including vo.3 in 2023 and v1 in 2024) and the next major update to the Land targets. Most importantly, this version of the land targets is designed to incentivize corporate actions that will align with the delivery of the next generation of Land targets, and the data that companies will collect and analyze for this target guidance will be directly relevant as Land targets evolve with the developing science.

#### i. How to determine if your company must set Land targets

Setting Land targets is part of the five-step process for setting science-based targets for nature. Before using the Step 3 land methods, companies <u>must</u> complete Step 1: Assess and Step 2: Interpret & Prioritize. These steps of the SBTN target-setting process enable companies to determine which pressures on nature they must address with targets, and which parts and locations of their business may represent the highest priority starting point.

Companies will be required to adopt each of the three Land targets depending on a combination of:

- 1. Their material pressures on terrestrial ecosystem use and change or soil pollution as determined by using the Step 1 guidance from SBTN.
- 2. The company's designated sector(s), as defined by the International Standard Industrial Classification of All Economic Activities (ISIC). See Table 3 below.
- 3. The size of the company as measured by full-time equivalent employees (Land Footprint Reduction target only).
- 4. The company's GHG emissions and/or land footprint (No Conversion of Natural Ecosystems and Land Footprint Reduction targets only).

Depending on the above criteria, each target will be one of the following:

- a. Required
- b. Recommended
- c. Not required
- d. Not applicable

Companies must address the applicability of each Land target independently. Each target section in this guidance displays these requirements as a flow chart and provides more details around their scope across direct operations, and sourcing from different stages of the value chain.

Table 2: Pressure categories covered by SBTs for nature, from SBTN Step 1.

Pressures in bold and marked with a \* are those covered in the SBTs for land methods. Companies that have material contributions to these, as identified in Step 1, will be required to set and validate targets to make claims about SBTs for nature.

IPBES Pressure Category	SBTN Pressure Category		
Ecosystem use or change	Terrestrial ecosystem use or change <sup>*</sup>		
	Freshwater ecosystem use or change		
	Marine ecosystem use or change		
Resource exploitation	Water use		
	Other resource use (minerals, fish, other animals, etc.)		
Climate change	GHG emissions		
Pollution	Non-GHG air pollutants		
	Water pollutants		
	Soil pollutants*		

IPBES stands for the Intergovernmental Science-Policy Platform on Biodiversity and Ecosystem Services

Companies that meet the materiality thresholds for land pressures in SBTN Step 1: Assess can use Table 3 as a quick guide to understand which Land targets are required, recommended, not required, or not applicable based on their ISIC sector(s). For cross-referencing the major sector classification systems, please refer to the crosswalk sector classification guidance in the <a href="majorearth">supplementary material</a>.

To have Land targets validated, companies will need to meet the requirements under each of the targets for which they are responsible. Companies that are unable to meet these requirements will not be able to validate nor make claims on SBTs for land or SBTs for nature.

The sector requirements table (Table 3) represents the SBTN Land Hub's interpretation of the materiality screening from Step 1. In the table, targets are highlighted as required if this is the case for either the company's direct operations or upstream activities. Consulting Table 3, companies can determine, based on their sector, which land

targets they are required to set. However, that determination *must* be made consistent with Steps 1 and 2 (the information introduced in Step 1b and reflecting the target boundary and prioritization determined within the Step 2 methods). The company-specific impacts relative to each pressure category within the current scope of SBTs for nature must be reflected in the extent of their requirements for setting and validating targets.

Please note that because the tools used for the Step 1a materiality screening are based on global sectoral performance, some companies may find that they have lower contributions to pressures than would require them to set science–based targets for land. In these cases, companies will be required to submit a rationale to SBTN to justify the exclusion of activities from the scope of their targets.

Table 3: Sector target-setting requirements for Land SBTs (direct operations and upstream impacts).

Sector (ISIC)	No Conversion of Natural Ecosystems	Land Footprint Reduction	Landscape Engagement
Manufacture of food products	Required	Required	Required
Manufacture of beverages	Required	Required	Required
Manufacture of tobacco products	Required	Required	Required
Manufacture of textiles	Required	Required	Required
Manufacture of wearing apparel	Required	Required	Required
Manufacture of leather and related products	Required	Required	Required
Biofuel*	Required	Required	Required
Agriculture	Required by FLAG	Required	Required
Wholesale trade	Required by FLAG	Required	Required
Retail trade	Required by FLAG	Required	Required
Accommodation and food service	Required by FLAG	Required	Required
Fishing and aquaculture	Required	Required	Required
Real estate activities	Required	Not required	Required
Forestry and logging	Required	Not required	Required
Sports activities and amusement and recreation activities	Required	Not required	Required
Support activities for crop production	Required by FLAG	Required by FLAG	Required
Manufacture of chemicals and chemical products	Required by FLAG	Required by FLAG	Required
Manufacture of basic pharmaceutical products	Required by FLAG	Required by FLAG	Required
Manufacture of furniture	Required by FLAG	Required by FLAG	Required
Manufacture of rubber and plastics products	Required by FLAG	Required by FLAG	Required
Manufacture of machinery and equipment	Required by FLAG	Required by FLAG	Required
Manufacture of computer, electronic and optical products	Required IFC PS 6	Not applicable	Required
Manufacture of refined petroleum products	Required	Not applicable	Required
Manufacture of wood and of products of wood	Required	Not applicable	Required
Manufacture of paper products	Required	Not applicable	Required
Other consumer goods manufacturer*	Required	Not applicable	Required
Manufacture of basic metals	Required IFC PS6	Not applicable	Required
Manufacture of coke and refined petroleum products	Required IFC PS6	Not applicable	Required
Manufacture of other non-metallic mineral products	Required IFC PS6	Not applicable	Required
Manufacturing, other	Required IFC PS6	Not applicable	Required
Manufacture of fabricated metal products, non-machinery	Required IFC PS6	Not applicable	Required
Mining of coal and lignite	Required IFC PS6	Not applicable	Required
Extraction of crude petroleum and natural gas	Required IFC PS6	Not applicable	Required
Mining of metal ores	Required IFC PS6	Not applicable	Required
Other mining and quarrying	Required IFC PS6	Not applicable	Required
Electricity, gas, steam, and air conditioning supply	Required IFC PS6	Not applicable	Required
Construction	Required IFC PS6	Not applicable	Required
Civil engineering	Required IFC PS6	Not applicable	Required
All other sectors*	Not required	Not applicable	Recommended

<sup>\*</sup>Not yet an ISIC sector classification

For a crosswalk between ISIC sectors and other sector classification systems please see the <u>supplementary material</u>

FLAG is the guidance from SBTi on for Food, Land and Agriculture impacts on climate. "Required by FLAG means that if a company is required under the FLAG guidance to set a target, here they would also be required to set a no conversion of natural ecosystems target.

IFC PS6 is the International Financial Corporation Performance Standard 6 on Biodiversity Conservation and Sustainable Management of Living Natural Resources. The IFC PS6 requirements are detailed in the No Conversion of Natural Ecosystems section.

#### Mandatory alignment with climate targets

Climate and nature goals can, and must, be achieved holistically. As a result, SBTN <u>requires</u> companies that are required to set Land targets to complement those targets with a target on land-based GHG emissions and removals following the SBTi FLAG methodology requirements (see <u>SBTi FLAG</u>). Therefore, a company that wants to set Land targets must also be committed to emissions reductions through SBTi should they qualify based on SBTi guidance (see Box 2).

Correspondingly, companies required by SBTi to set FLAG climate targets are <u>required</u> by SBTN to set a No Conversion of Natural Ecosystems target and a Land Footprint Reduction target (in this case, if they meet the company size requirement).

SBTi requirements for setting a FLAG target. Companies that meet these requirements must also set a No Conversion of Natural Ecosystems target under SBTN:

- Companies from the following SBTi-designated sectors:
  - Forest and paper products (forestry, timber, and paper) Food production (agricultural production)
  - b.
  - Food production (animal source) c.
  - Food and beverage processing
  - Food and stapes retailing
  - Tobacco
- Companies in any other sector with FLAG-related emissions that total more than 20% of overall emissions across scopes. The 20% threshold should be accounted for as gross emissions, not net (gross minus removals).

### How to determine if your company must set Target 1: No Conversion of Natural Ecosystems

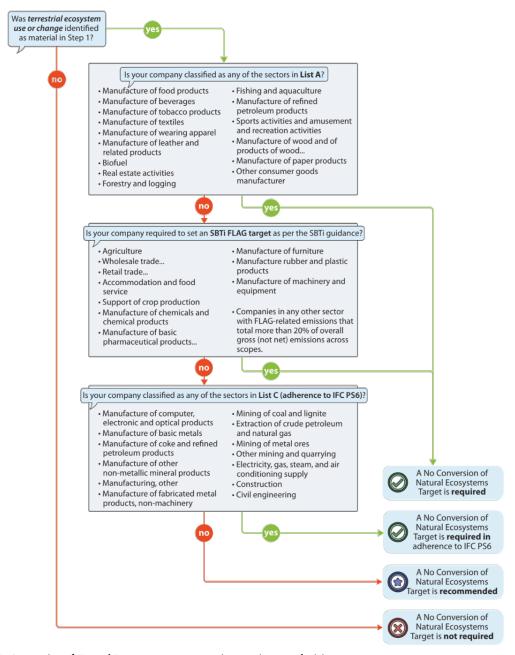
The No Conversion of Natural Ecosystems target is **consistent with existing zero deforestation commitments set within the soft commodity supply chains** of companies and consistent with the Accountability Framework initiative guidance.

There are two criteria that companies should assess to understand if they are required to set this target:

- 1. Terrestrial ecosystem use or change is material according to Step 1's materiality screening; OR
- 2. 20% or more of their GHG emissions come from a specific sector as listed in Table 3 that has land sector activities (e.g., agriculture, forestry, and other land use (AFOLU) emissions).

Additionally, for specific sectors, the No Conversion target is required but applies only to "Critical Habitat" or "High Conservation Value" areas (as per the International Financial Corporation Performance Standard 6 (IFC PS6) see Box 3).

Built on the sector requirements of Table 3, the decision tree below guides companies in understanding their target-setting requirements as they relate to No Conversion of Natural Ecosystems.



 $Figure \ 1: No\ Conversion\ of\ Natural\ Ecosystems\ target-setting\ requirement\ decision\ tree.$ 

- see <u>here</u> for SBTi FLAG requirements
- see <a href="here">here</a> for SBTN's Interim Target Framework requirements

Box 3: Adherence to IFC PS6 as part of a No Conversion of Natural Ecosystem target

Sectors that must set a No Conversion target but who belong to the list of sectors in Figure 1 List C must commit to No Conversion of areas identified through the PS6 or environmental assessment process as "Critical Habitat" or "High Conservation Value" areas.

The International Financial Corporation (IFC) Performance Standard 6 (PS6) on Biodiversity Conservation and Sustainable Management of Living Natural Resources is a familiar industry standard regarding the conversion of natural ecosystems. This standard helps companies plan for and address their impacts on biodiversity at a project level.

While companies setting science-based targets for nature may not be required to adhere to the IFC's performance standards as their operations may not be contractually tied to IFC financing, this standard still provides a useful outcome for how companies that cannot avoid land conversion can avoid impacts on natural ecosystems.

It is also likely that companies that have performed a Strategic Environmental Assessment (SEA) ahead of considering Land targets will be better placed to significantly avoid and reduce impacts on natural ecosystems. These Land targets internalize the outcomes of the IFC PS6 guidance with a notable exception on biodiversity offsets, which are not permitted. A key requirement under SBTN is that biodiversity offsets will not be accepted as compliant with a science-based target after the target dates required (see Table 6). This applies to all sectors. However, remediation for past conversion between the cut-off date and target validation is required. This differs from offsetting, as the intent is not to convert natural ecosystems and offset impacts elsewhere, but to remedy past conversion of natural land.

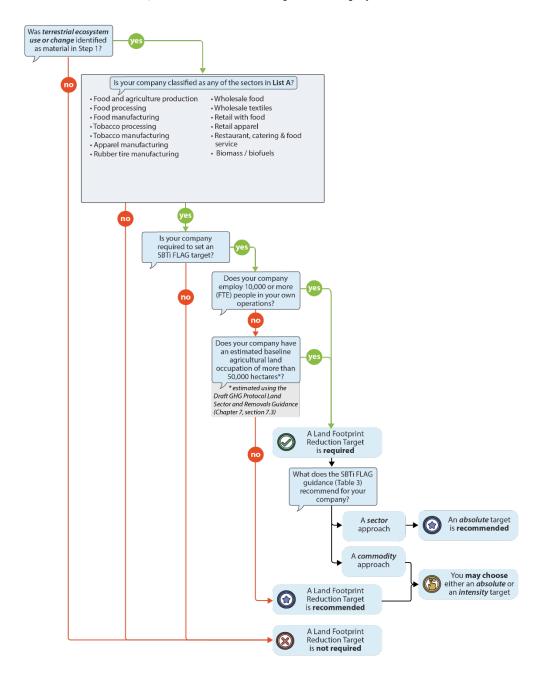
Companies seeking to utilize IFC's PS6 to comply with the SBTN No Conversion of Natural Ecosystems target must use PS6 and its guidance note (GN6) as implementation guidance. This applies regardless of whether PS6 requirements are officially triggered by PS1 requirements under the IFC process. Companies must complete all relevant environmental and social management system activities included in the IFC PS6 guidance, including a strategic environmental assessment and declarations on compliance with PS6 criteria, and submit their initial and ongoing results to SBTN for validation.

As PS6 is an ongoing process, this documentation will vary based on the stage of company actions (e.g., before impacts occur, for ongoing sites, following activities). This includes demonstrating, where applicable within the target boundary, that no viable alternatives to the conversion of natural land exist. Where IFC PS6 guidance conflicts with SBTN guidance (e.g., supply chain) priority will be given to SBTN guidance. SBTN will develop a standardized reporting template that can be supported by full documentation necessary to demonstrate PS6 compliance with the No Conversion of Natural Ecosystems target for the affected sectors.

### How to determine if your company must set Target 2: Land Footprint Reduction

A company is required to set a Land Footprint Reduction target if it meets the following criteria:

- 1. Terrestrial ecosystem use or change is material according to Step 1a materiality screening; AND
- 2. It produces or sources agricultural products, i.e., it is included in Land Footprint Reduction—List A in Figure 2; AND
- 3. It is required to set an SBTi FLAG target; AND
- 4. One or both of the following applies:
  - g. It has a baseline agricultural land footprint of 50,000 hectares or more as calculated using Chapter 7 of the draft Greenhouse Gas Protocol Land Sector and Removals Guidance:
  - b. It has 10,000 or more full-time-equivalent employees.



The decision tree in Figure 2 visualizes these requirements and guides companies in understanding their target-setting requirements as they relate to Land Footprint Reduction. Companies that meet all criteria for this target, except for point 4, are recommended to set a Land Footprint Reduction target but are not required to. Further considerations for smaller companies are found in Chapter 2.

Figure 2: Land Footprint Reduction target-setting requirement decision tree.

## How to determine if your company must set Target 3: Landscape Engagement

A company is <u>required</u> to set a Landscape Engagement target if:

- 1. Terrestrial ecosystem use or change OR soil pollution are material according to Step 1a materiality screening; AND
- 2. Table 3 indicates that a Landscape Engagement target is required for all ISIC designated sector(s), except for "manufacture of machinery and equipment" and "other sectors".

For those companies that are <u>not required</u> to set a Landscape Engagement target, SBTN still <u>recommends</u> that these companies set such a target. Engaging in landscape initiatives will be a positive contribution to the transformation needed in our economic systems and the way these interact with the people and places where they operate and can generate benefits for the company.

The decision tree below visualizes these requirements and guides companies in understanding their target-setting requirements as they relate to the Landscape Engagement target.

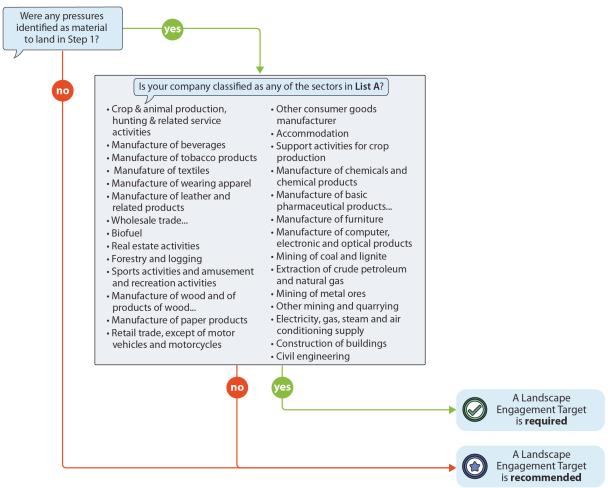


Figure 3: Landscape Engagement target-setting requirement decision tree.

#### Step 2 Interpret & Prioritize

For prioritization of locations and the selection of landscapes, which is required for setting Target 3 on Landscape Engagement, please see section 3.2.1.

#### ii. Data requirements to set Land targets

Setting Land targets requires data collection and management. Data requirements vary according to the stages of the value chain where a company operates and according to those from which it is sourcing.

Please refer to Table 4 for the definitions of stages of the value chain.

Table 4: Value chain definitions

Value chain	Definitions		
Operational site	Operational locations within a company's value chain/spheres of control and influence (including direct operations). Sites can include operations from any phase of a product's life cycle, from extractive operations, production facilities, logistics facilities, wholesale and retail, and recycling/end of life.		
Direct operations	All activities and sites (e.g., buildings, farms, mines, retail stores) over which the enterprise has operational or financial control. This includes majority-owned subsidiaries.		
First point of aggregation	Commodity-specific "first points of aggregation" are listed in Annex 1.b		
Upstream	Sourcing separated into:  - Sourcing from producers and from "first point of aggregation", and - Sourcing from stages of the value chain that are downstream from the first point of aggregation.		

The headline data requirements for Step 3: Land are outlined below and summarized in Table 5. These requirements build on those previously introduced for Step 1: Assess and Step 2: Interpret and Prioritize. Companies that have already collected data and completed these initial steps should have much of the data and data structure needed for setting SBTs for land.

#### Target 1: No Conversion of Natural Ecosystems

To set a No Conversion of Natural Ecosystems target, companies need to collect data on:

- Location and delineated area of production units of high-impact commodities that they own or manage (see definitions for ownership and high-impact commodities in Step 1 methods).
- Project site areas (e.g., farms, mining, infrastructure, and construction sites) that they own or manage.
- Geographic origin and volumes of high-impact commodities in their supply chains at the production unit level or subnational sourcing area level (see Annex 1a for more information on conversion-driving commodities).
  - a. When the origin of all commodities is not yet known at this scale, companies must disclose the volumes of each commodity that is known only at the resolution of the country level. Companies must also disclose the volumes of each commodity that is of unknown origin and hence included in target boundary B as per Step 2 requirements.
- For producers, site owners, site operators, and companies sourcing from producers or from first point of aggregation, the amount of natural ecosystem conversion that occurred after the company's cut-off date on sites it owns or manages, on production units known to be in its supply chains, or in sourcing areas from which it sources commodity volumes.

The information below provides further guidance on how to meet data requirements for setting the target (in Year o), which must not be confused with data requirements for meeting target requirements by target dates (i.e., the date when deforestation and conversion-free status must be proved).

#### **Direct operations**

Data requirements for target setting are met when all production units and project sites are demarcated by georeferenced boundaries (i.e., polygons), with the exception of small sites (less than 10 ha), for which one point coordinate near the center of production is sufficient.

Around this point coordinate, a circular buffer with a 12.75-ha area must be drawn to identify potential conversion occurring within the buffer. Should conversion events be detected in this buffer area, further assessment will be required to identify the real extent of conversion linked to direct operations of the company.

Companies are required to account for conversion post cut-off date(s) for their direct operations.

#### **Upstream**

Data requirements for target setting are met when all volumes of high-risk, land conversion-driving commodities purchased directly from suppliers or from first point aggregators are identified and communicated following these requirements:

- Volumes are disaggregated per commodity and per traceability level
- Volumes are linked to production unit, sourcing area/jurisdiction/subnational level of origin, or country
  of origin (with ability to obtain sub-national data)
- Inclusion in Step 2: target boundary B (global sourcing data);

#### AND/OR

 Volumes are physically certified using a scheme that delivers no-conversion assurance based on physical chain of custody systems.

Companies that are purchasing directly from raw material producers or the aggregators of these goods are also required to account for conversion that occurred post cut-off date(s) in the production units or sourcing areas from which they source. For all volumes included in target boundary A, companies are required to provide spatial data for production units or sourcing areas linked to those volumes with an assessment of post-cut-off date(s) conversion.

For companies that are purchasing further downstream than the point of aggregation, data requirements for target setting are met when all volumes of high-risk, land-intensive commodities purchased are identified and communicated following these requirements:

- Volumes are disaggregated per commodity and per traceability level
- Target boundary A (production unit, sourcing area/jurisdiction/subnational level of origin, national level of origin)
- Target boundary B (global sourcing data);

#### AND/OR

 Volumes are physically certified using a scheme that delivers no-conversion assurance based on physical chain of custody systems.

Please see section 1.1 for an overview of target requirements and section 1.3.4 on how to assess compliance with target requirements by target dates.

#### **Target 2: Land Footprint Reduction**

To set a Land Footprint Reduction target, companies need to collect data on:

- Hectares of agricultural land in direct operations or upstream (in company supply chain).
- Volume of all material agricultural commodities produced or sourced.
- Primary or statistical data on yields (production per hectare) of those commodities.

Box 4: Note for statistical data for Land Footprint Reduction

Note that for statistical data, if the company has already calculated GHG emissions associated with its land-based operations (scope 1) and/or upstream activities (scope 3), in line with reporting via the GHGP and/or target setting via SBTi, the company is likely to already have its "activity data" on quantities of agricultural products produced or sourced well-organized for calculating the associated land footprint. The company may even be able to use the same environmental database that it used to calculate GHG emissions (e.g., Ecoinvent) to also calculate land footprint. Companies should follow the accounting guidance in the Greenhouse Gas Protocol Land Sector and Removals Guidance (sections 7.3 and 17.3 on "land occupation") to calculate the land footprint associated with the products they produce or source.

#### **Target 3: Landscape Engagement**

To set a Landscape Engagement target, companies need to collect data on:

- Location and delineated area of operational sites or sourcing areas pertaining to high-impact commodities and locations prioritized in Step 2.
- Origin and volumes at the production unit level or sourcing area level.
- Baselining for ecological and social condition of the landscape (see list of potential metrics in section 3.3.1 below).

All companies that select a landscape initiative will have to acquire data required by the Maturity Matrix in section 3.2.2 to demonstrate that the landscape initiative meets the minimum criteria for target validation.

Table 5: Version 0.3 SBT for land, specific data requirements

Target	Data	Data Type	Stage of the value chain relevant to requirement	Unit	Spatial data requirements (Georeferenced polygons of production units or sourcing areas)
		Location of all sites where high-impact commodities are produced	Producers and site owners/operators	Hectares	Required
		Areas converted after cut-off date	Producers and site owners/operators	Hectares	Required
	REQUIRED	Areas converted after cut-off date (for traceable volumes; full coverage required only by target date)	Sourcing from producers or first point of aggregation	Hectares	Required
No Conversion of Natural Ecosystems		Sourcing area and volumes of high-impact commodities purchased	Sourcing from producers or first point of aggregation	Hectares and Metric tons or equivalent from each area	Recommended
,		Sourcing area of high-impact commodities purchased	Sourcing downstream from first point of aggregation	Hectares	Recommended
		Volumes of high-impact commodities	Sourcing downstream from first point of aggregation	Metric tons (or equivalent)	Recommended
		Production unit	Sourcing from producers or first point of aggregation	Hectares	Recommended
	Recommended	Production unit or sourcing areas of high-impact commodities purchased	Sourcing downstream from first point of aggregation	Hectares	Recommended
	REQUIRED	Volumes of agricultural commodities produced by production location (primary or statistical data)	Producers and site owners/operators	Metric tons	Recommended
		Data on operational sites where commodities are produced (spatial or statistical)	Producers and site owners/operators	Hectares	Recommended
		Volumes of agricultural commodities purchased (primary or statistical data, differentiated to the extent possible by sourcing location)	Sourcing from producers or first point of aggregation	Metric tons	Not required
Land Footprint Reduction		Yield of each product purchased (statistical data, matched to the extent possible with the sourcing locations linked to the purchasing volume data above (e.g., national or subnational yield data)	Sourcing from producers or first point of aggregation	Metric tons per hectare per year	Not required
		Sourcing downstream from first point of aggregation	Sourcing downstream from first point of aggregation	Metric tons	Not required
		Yield of each product purchased (statistical data, matched to the extent possible with the sourcing locations linked to the purchasing volume data above (e.g., national or subnational yield data)	Sourcing downstream from first point of aggregation	Metric tons per hectare per year	Not required
	REQUIRED  Recommended	Location of all operational sites (at ecosystem level) prioritized in Step 2	Producers and site owners/operators	Hectares	Required
		Sourcing area and volumes of high-impact commodities purchased and volumes of high-impact commodities	Sourcing from producers or first point of aggregation	Hectares and Metric tons or equivalent from each area	Recommended
Landscape Engagement		Sourcing area of high-impact commodities purchased	Sourcing downstream from first point of aggregation	Hectares	Not required
		Volumes of high-impact commodities	Sourcing downstream from first point of aggregation	Metric tons (or equivalent)	Not required
		Operational site	Sourcing downstream from first point of aggregation	Hectares	Not required
		Production unit or sourcing areas of high-impact commodities purchased	Sourcing downstream from first point of aggregation	Hectares	Recommended

# Target 1: No Conversion of Natural Ecosystems

To set and validate science-based targets for land, companies in sectors with material land pressures on terrestrial ecosystem use or change (see Figure 1 and Table 3) are <u>required</u> to commit to No Conversion of Natural Ecosystems. The target dates for achieving conversion-free operations and supply chains are differentiated according to the level(s) at which a company operates along supply chains, the type of commodities sourced, and the origins of those commodities.

This chapter of the SBTN Land Guidance sets out:

- 1. The details of the No Conversion of Natural Ecosystems target.
- 2. How companies will set the target.
- 3. How companies will account for and communicate about conversion.
- Technical annexes and supplementary material articulating the scientific bases of the target and other supporting materials.

#### 1.1. Details of No Conversion of Natural Ecosystems target

The intention of the No Conversion of Natural Ecosystems target is to avoid the wholesale change of a natural ecosystem to another land use, or a profound change in a natural ecosystem's species composition, structure, or function.

For this method, conversion is defined as including severe degradation or the introduction of management practices that result in substantial and sustained change in the ecosystem's former composition, structure, or function or that of the species that inhabit it. Changes to natural ecosystems that meet these criteria are considered conversion within the scope of these methods regardless of whether the conversion itself is legal.

Companies in certain sectors, with material land pressures on terrestrial ecosystem use or change, will commit to No Conversion of Natural Ecosystems after a fixed **cut-off date** (see Box 5).

Box 5: Defining cut-off dates and target dates

**Cut-off dates**: To assess whether land conversion has occurred, land use change events are considered over an assessment period lasting from a cut-off date until the present.

The cut-off date provides a baseline for the target; after this date, any conversion of natural ecosystems on a given site renders the materials produced on that site non-compliant with a no-conversion target.

As recommended by the Accountability Framework initiative (AFi), cut-off dates should align with existing sectoral or regional cut-off dates where they exist, such as the Amazon Soy Moratorium, and cut-off dates associated with certification should not be later than 2020.

Target dates: Target dates are the time by which companies must achieve their Land targets.

For SBTN Land Target 1 (No Conversion of Natural Ecosystems), **companies** <u>must use</u> **cut-off dates no later than 2020 as the reference for assessing conversion of natural ecosystems** (forests and non-forests). Where other cut-off dates earlier than 2020 exist, companies <u>must</u> use those earlier dates (e.g., sectoral and regional cut-off dates).

#### Target dates for deforestation

Please note that the target dates for achieving the no-conversion requirements are for the combined objective of no deforestation and no conversion together. However, companies must meet the no-deforestation component of these requirements by 2025, for all stages of the value chain. This requirement is aligned with the <a href="Accountability Framework"><u>Accountability Framework</u></a> and the <a href="SBTi FLAG"><u>SBTi FLAG</u></a> requirements.

Table 6: No-conversion targets: stages of the value chain and their defined target dates. "Global conversion-driving commodities" and "Regional conversion-driving commodities" are outlined in Annex 1a.

No Conversion of Natural Ecosystems: Target requirements				
Stage of value chain	Location of operation	Deforestation and conversion free (DCF) target* Cut-off dates must not be later than 2020		
Site owners/operators	All natural lands	2025: 100% DCF across all sites		
Producers	All natural lands	2025: 100% DCF across Global and Regional conversion driving commodities (Annex 1)		
Stage of value chain	Origin of commodities	"Global conversion -driving commodities"	"Regional conversion- driving commodities"	
	Core Natural Lands	2025: 100% DCF		
Sourcing from producers and from first point of aggregation	All natural lands	2027: 80% DCF 2030: 100% DCF		
Sourcing from stages downstream of	Core Natural Lands	2025: 80% DCF 2027: 100% DCF	2027: 80% DCF 2030: 100% DCF	
first point of aggregation	All natural lands	2027: 80% DCF 2030: 100% DCF	2030: 100% DCF	

#### \*Notes:

### Materiality threshold for high-impact commodities of both global conversion- and regional conversion-driving commodities

Companies sourcing high-impact commodities must set targets to manage all impacts associated with these. For the land targets, companies should focus on the commodities that are major drivers of conversion. These can be found in the Step 1 High Impact Commodity List, which covers commodities relevant for all pressures, and in Annex 1a of this document.

#### Target dates in adherence to IFC PS6

Sectors that must set a No Conversion target but who belong to the list of sectors in Figure 1 List C must commit to No Conversion of areas identified through the PS6 or environmental assessment process as "Critical Habitat" or "High Conservation Value" areas.

These sectors must achieve zero conversion in these areas by 2025 and remediate all post-cut-off date(s) conversion (see section 1.3). In addition, these sectors must clearly demonstrate that in areas identified as "natural land" that there are no viable alternatives before conversion—as defined by the SBTN Natural Lands Map.

Companies sourcing commodities extracted and produced by these sectors must comply with the following requirements:

- sourcing from producers/extractors must ensure no conversion of Critical Habitat and High Conservation Value areas by 2025.
- sourcing from further downstream must ensure compliance by 2027.

The target dates listed above follow an analogous approach to those defined in section 1.2.2 for Core natural lands.

#### General disclaimer – Consideration of local rights and needs when setting conversion targets.

Comprehensive guidance for companies on where to avoid the conversion of natural ecosystems is incomplete without a consideration of natural ecosystems that have cultural or social importance for people. In any guidance

<sup>1.</sup> Companies must meet no-deforestation by 2025 for all stages of the value chain, in alignment with AFi and the SBTi FLAG requirements. 2. Companies can and should define target dates that are more ambitious than those required should they be able to meet the requirements in less time, if a regional or place-based initiative has a more ambitious target date, or should global progress on conversion-free commitments for a specific commodity exceed these target requirements. For example, if a company has an existing zero-deforestation commitment and/or are working in support of the Accountability Framework initiative's 2025 target date ambition for high-risk commodities

on decisions regarding the conversion of natural ecosystems are made, companies should ensure that they have understood and respected the rights of Indigenous People, particularly the right to Free, Prior and Informed Consent (FPIC), and have engaged in collaborative land use planning processes with local stakeholders for that conversion, and that their actions during the tenure of their operations and beyond ensures respect for the land and human rights of those communities.

It is beyond the scope of this guidance to provide global data for how conversion may or may not affect cultural or social importance. In this regard, companies should assess the potential adverse impacts of conversion on the human and land rights of affected stakeholders as part of a landscape initiative, especially as it relates to their Landscape Engagement targets and following SBTN Stakeholder Engagement Guidance. Additional guidance is available through the <u>United Nations General comment No. 26 (2022) on Land and Economic, Social and Cultural Rights and the United Nations Guiding Principles on Business and Human Rights.</u>

#### 1.2. How to set a No Conversion of Natural Ecosystems target

All companies required to set a No Conversion of Natural Ecosystems target according to section ii, "How to determine if you must set Land target," must follow the procedure below to identify target requirements and prepare all required materials to be submitted to SBTN for target validation.

Target dates and requirements differ according to the level at which a company operates along supply chains, the type of commodities sourced, and the origins of those commodities. See Table 6 for the target requirements, and section 1.2.2 for the definition of Core Natural Lands for the No Conversion target.

Note on Step 2 - Interpret & Prioritize. *All locations and activities within the target boundaries (for direct operations and upstream target boundary A)* <u>must</u> be included to avoid leakage between locations. Companies may follow the prioritization approach in Step 2, but all locations must be included within the scope in the first year that targets are set.

#### 1. Understand target dates and requirements

There are multiple pathways companies may need to follow to be compliant with the No Conversion method. For example, a company may follow requirements for volumes of high-impact commodities that are sourced directly from producers or from the first point of aggregation and follow a different approach for their no conversion target regarding sourcing from companies further downstream in the value chain.

#### 2. Prepare baseline data

- Pinpoint direct operations sites and upstream activities on the Natural Lands Map
- Assess 2020 Natural Land baselines against target setting date (year 0) conversion

#### 3. Prioritize locations

• Use Core Natural Lands to determine the required and phased approach to target setting

#### Set targets

• Use requirements specific to value chain locations and commodities sourced to set targets

#### Submit for validation

• Once a company is ready to submit its data for target validation (see section 1.4) and the target is approved, a company can make a public statement as outlined in the SBTN claims guidance.

The process and conditions around measuring the conversion of natural ecosystems, allocating responsibility for such conversion, and setting targets will be divided into:

- Methods for setting no conversion targets on direct operations; and
- Methods for targets on upstream sourcing of goods or services that lead to natural ecosystem conversion.

#### How to prepare baseline data

#### Producers, site owners, and site operators must:

- a. Map production units (and other operational areas) and locate them within the Natural Lands Map (see section 1.2.1 below).
- b. Account for any conversion of natural ecosystems at the level of production unit that occurred after the cut-off date(s), consulting the Natural Lands Map.
- c. Set a no-conversion target for all production units and operational areas.

#### Those engaged in sourcing from producers or from first point of aggregation must:

- a. Map the value chain and identify the origin of volumes of all material global and regional conversion-driving commodities (Annex 1a) to the production unit or sourcing area (see traceability requirements in Step 2 and Annex 1c).
- b. Account for conversion of natural ecosystems at the level of production unit that occurred after the cut-off date(s), consulting the Natural Lands Map.
- c. Calculate the percentage of commodity volumes in compliance with deforestation and conversion-free requirements.
- d. For volumes that are not yet traceable, engage the supply chain to enhance traceability and increase the percentage of volumes in compliance with deforestation- and conversion-free requirements in line with target dates.

#### Those engaged in sourcing from stages of the value chain downstream the first point of aggregation must:

- a. Map the value chain and identify the origin of volumes of all material global and regional conversion-driving commodities (Annex 1a) to the production unit or sourcing area.
- b. Account for the percentage of commodity volumes in compliance with deforestation and conversion-free requirements.
- c. For volumes that are not yet traceable, engage the supply chain to enhance traceability and increase the percentage of volumes in compliance with deforestation- and conversion-free requirements in line with target dates.

See Annex 1b for details on distinguishing between activities situated at different points of the value chain.

#### 1.2.1. Using the SBTN Natural Lands Map

For all companies setting No Conversion targets, the newly created Natural Lands Map must be used to:

- Estimate natural ecosystem conversion since 2020 (or earlier) that is associated with the company's operations or commodity volumes in its supply chains.
- Provide the data necessary for companies to operationalize a 2020 cut-off for no-conversion calculations.

Details on how to use the Natural Lands Map are included in Annex 1d.

The process and conditions around measuring the conversion of natural ecosystems, allocating responsibility for such conversion, and setting targets will be divided into:

- methods for setting no-conversion targets on direct operations; and
- targets around upstream sourcing of goods or services that lead to natural ecosystem conversion.

In this process, preventing the conversion of natural ecosystems starts with defining natural lands and estimating where they exist by delineating them on a map.

For the map, natural lands are defined in line with AFi's definition of a natural ecosystem as "one that substantially resembles—in terms of species composition, structure, and ecological function—what would be found in a given area in the absence of major human impacts" and can include managed ecosystems as well as degraded ecosystems that are expected to regenerate either naturally or through management (AFi, 2019). 18

According to AFi, natural ecosystems include:

 $<sup>^{\</sup>scriptscriptstyle 18}\ https://accountability-framework.org/wp-content/uploads/2019/07/Definitions.pdf$ 

- Largely "pristine" natural ecosystems that have not been subject to major human impacts in recent history.
- Regenerated natural ecosystems that were subject to major impacts in the past (for instance by agriculture, livestock raising, tree plantations, or intensive logging) but where the main causes of impact have ceased or diminished, and the ecosystem has attained species composition, structure, and ecological function similar to prior or other contemporary natural ecosystems.
- Managed natural ecosystems (including many ecosystems that could be referred to as "semi-natural")
  where much of the ecosystem's composition, structure, and ecological function are present; this includes
  managed natural forests as well as native grasslands or rangelands that are, or have historically been,
  grazed by livestock.
- Natural ecosystems that have been partially degraded by anthropogenic or natural causes (e.g., harvesting, fire, climate change, invasive species, or others) but where the land has not been converted to another use and where much of the ecosystem's composition, structure, and ecological function remain present or are expected to regenerate naturally or by management for ecological restoration.

While natural forests are of course part of natural ecosystems, a detailed forest definition is also provided by AFi:

Forests are defined as "land spanning more than 0.5 hectares with trees higher than 5 meters and a canopy cover of more than 10 percent, or trees able to reach these thresholds *in situ*. It does not include land that is predominantly under agricultural or other land use" (AFi, 2019).

**Natural forests** are defined as possessing "many or most of the characteristics of a forest native to the given site, including species composition, structure, and ecological function."

Natural forests include primary forest, regenerated second-growth forests, managed natural forests, and forests that have been partially degraded but still retain their composition, structure, and ecological function or are expected to regenerate naturally or by management for ecological restoration. Natural forest and tree plantations are mutually exclusive (AFi, 2019).

**AFi's conversion definition** is used also in anticipation of utilizing the Natural Lands Map for future monitoring purposes, which includes "a change to another land use or profound change to composition, structure, or function" (AFi, 2019). Such changes are considered ecosystem conversion regardless of whether or not the change was legal.

In the context of this guidance the SBTN Natural Lands Map is not intended to:

- Be a resource for scientific research and analysis.
- Supplant existing research and biophysical mapping and analysis on ecosystem science.
- Define ecosystems and/or working lands.
- Be used to assess the quality of ecosystems, including value for biodiversity.

This map demonstrates a conservative approach to mapping non-natural lands, meaning that decisions were made with the aim of being precautionary in assigning a non-natural classification.

Due to the lower resolution and variation in accuracy of some of the input data, additional data were used, where available, to apply additional conditions before removing non-natural classes as an added precautionary step. As a result of the conservative approach, the final dataset may overestimate the area of natural lands in some regions.

Due to this, it is essential that this map be strictly applied to setting a corporate No Conversion of Natural Ecosystems target within SBTN Land Methods and not used to assess the extent of natural or non-natural ecosystems.

To develop this map, the approach for identifying natural lands across the globe has been to combine the best available global spatial data on land cover/land use into a single harmonized map at a 30-meter resolution. The land cover data that were best for distinguishing between natural and non-natural land covers have been assessed and selected, using additional data where necessary (see: <a href="technical documentation of Natural Lands Map">technical documentation of Natural Lands Map</a>).

Where available, local/regional data will continue to be incorporated and prioritized to ensure that local and regional knowledge is best reflected in the map.

The AFi definition of natural ecosystems has been operationalized based on existing landcover/land use data in the Natural Lands Map. Table 1 in the <u>technical documentation</u> of the map shows the AFi operational guidance and describes how it was used to develop the mapping approach. Specific data and methods used are described in section 2.2 and 2.3 of the technical documentation.

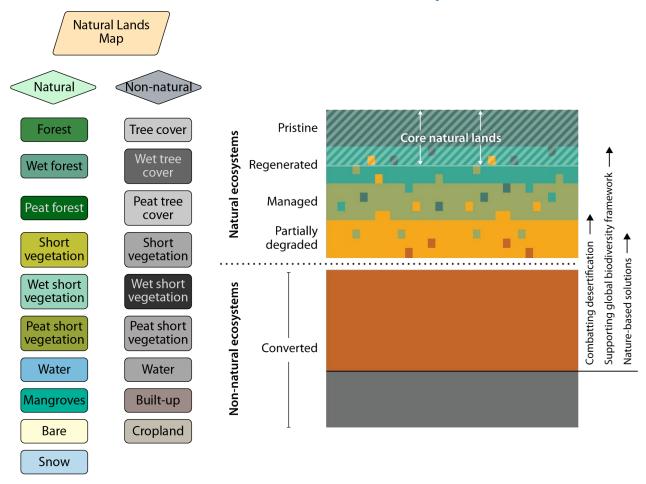
In the absence of specific definitions for other ecosystems from AFi, the Natural Lands Map is built on other definitions from available data. Here, natural grasslands are defined as areas of land with vegetation shorter than 5 meters and a livestock density based on the top 5% of cattle (>45.15 per km²) and top 1% of buffalo, goats, and sheep, and can include areas of land dominated by grass or shrubs. <sup>19</sup> Water is defined as surface water present 20% or more of the year. Snow and ice include any permanent snow and ice. Wetlands are transitional ecosystems with saturated soil that can be inundated by water either seasonally or permanently and can be covered by short vegetation or trees.

The land-cover classes included in the map are largely drawn from two maps of global land cover for 2020:

- (1) WorldCover, a 10-meter resolution dataset created by the European Space Agency (Zanaga et al., 2021). <sup>20</sup>
- (2) Global Land Use and Land Cover Change, a 30-meter resolution dataset created by the Global Land Analysis and Discovery Lab at the University of Maryland (Hansen et al., 2022.<sup>21</sup>; Potapov et al., 2022.<sup>22</sup>).

Both share a similar classification scheme and were compared to decide which made a "best fit" for this map.

(See Table 2A and 2B of the full technical documentation of the Natural Lands Map)



Figure~4: Land-cover~classes~of~the~SBTN~Natural~Lands~Map~and~the~classification~categories~of~natural~ecosystems.

Note: This figure outlines the range of what is considered "natural" for inclusion in the SBTN Natural Lands Map. Core Natural Lands are a priority designation within Natural Lands. Here they are indicated as primarily pristine or regenerated ecosystems, though the data in the Map may identify Core Natural Lands within managed or partially degraded ecosystems as well.

<sup>19</sup> Natural short vegetation has livestock density lower than this threshold, as the high-density threshold was used to classify non-natural areas.

<sup>20</sup> https://worldcover2020.esa.int/download

 $<sup>^{\</sup>rm 21}$  https://iopscience.iop.org/article/10.1088/1748-9326/ac46ec

<sup>&</sup>lt;sup>22</sup> https://glad.umd.edu/users/Potapov/GLCLUC2020/frsen-03-856903.pdf

Natural Lands Map: <a href="https://wri-datalab.earthengine.app/view/sbtn-natural-lands">https://wri-datalab.earthengine.app/view/sbtn-natural-lands</a>
<a href="Technical documentation">Technical documentation</a>

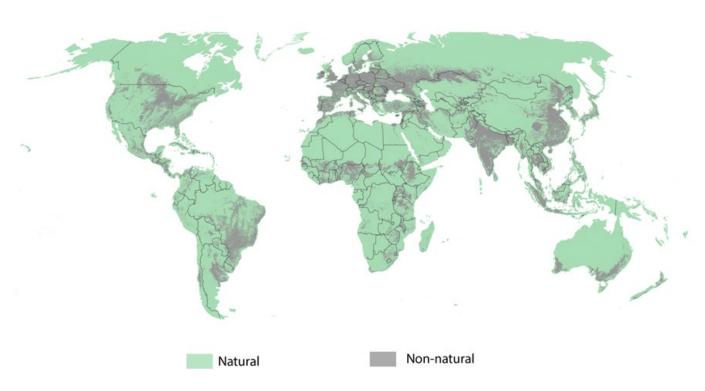


Figure 5: Natural Lands Map

Note: There is no data on the glaciers of Greenland. The global scale of the map obscures data at a smaller scale, meaning that areas that look entirely natural or non-natural at the global level will likely have significantly more diversity in classification at a 30-meter resolution of the map.

Table 7: Examples of ecosystem types that may be included under the map's natural land-cover classes.33

Natural land-cover class	Class definition	Ecosystem examples
Forest	Areas with tree cover greater than or equal to 5 meters in height spanning more than 0.5 hectares.	Rainforests, dry forests, montane rainforests, heath forests, temperate forests, boreal forests, woodlands, some types of savannas.
Short vegetation	Areas of land with vegetation shorter than 5 meters, including areas of land dominated by grass or shrubs.	Grasslands, shrublands, heathlands, steppes, vegetated deserts and semi-deserts, some types of savannas.
Wetlands	Transitional ecosystems with saturated soil that can be inundated by water either seasonally or permanently and can be covered by short vegetation or trees.	Peatlands, mangroves, inland, coastal, saline, freshwater, brackish.
Water	Surface water present 20% or more of the year, where water is the dominant class.	Rivers, lakes, coastal inlets, bays, lagoons.
Snow/ice	Areas covered by permanent snow or ice.	Glaciers, perennial snowfields.
Bare land	Areas with exposed rock, soil, or sand with less than 10% vegetated cover.	Sparsely vegetated deserts, lava flows, screes, alpine rocky outcrops, sandy shorelines.

Note: The ecosystem examples included in this table are not an exhaustive list of all ecosystems included within each land-cover class but are illustrative examples of some types of ecosystems that may be included. Land-cover classes are defined based on the biophysical presence and coverage of certain types of vegetation or landforms, and thus a similar type of ecosystem in different regions may fall into different land-cover classes depending on the biophysical characteristics present. In cases where local data was incorporated, we adopted the local definition of the land cover; therefore, there may be inconsistencies in how land-cover classes are defined (e.g., tree height threshold for forests).

-

<sup>&</sup>lt;sup>23</sup> For a full description of land cover classes, please see table 8 in the <u>technical documentation of the map</u>.

#### 1.2.2. Core Natural Lands

The guidance outlining how a company sets Land targets in support of No Conversion of Natural Ecosystems will require a phased approach. While immediate action is intended to eliminate the conversion of ecosystems, many companies contend with the realities of complex operations and supply chains. In many supply chains, the degree of traceability needed to set a science-based target is currently lacking. To stop ecosystem conversion and set a validated science-based target for land, companies will be required to make investments in traceability in key supply chains where it is lacking.

The phased approach of the No Conversion of Natural Ecosystems target requires companies to undertake a spatial prioritization of natural land, focusing no conversion efforts on the most immediate needs. For many companies that have deforestation-free commitments, this process will be familiar, and all natural forests are a key component of Core Natural Lands for this reason. However, for this target, deforestation is included as one of many types of natural ecosystem conversion, which includes all natural, terrestrial lands.

Termed "Core Natural Lands" in this guidance, these areas represent a spatial prioritization that will help companies determine where to focus their initial efforts on eliminating ecosystem conversion within natural lands identified by the SBTN Natural Lands Map that may not be entirely covered by the prioritization approach in Step 2.

"Core Natural Lands" refers to places with acknowledged ecological importance that require immediate action to prevent conversion due to:

- Existing legislation and/or initiatives, which include commitments to deforestation and conversion-free commodities.
- Extinction/collapse risk, irreplaceability, or natural uniqueness. 2.
- Maintaining natural ecosystem contiguity or intactness. 3.
- The provision of critical natural assets or contributions to people.

Core Natural Lands compiles several relevant datasets to highlight areas of natural land that exhibit exceptional ecological importance. These include the minimum land areas for conserving terrestrial biodiversity (Allan et al., 2022<sup>24</sup>), natural ecosystem areas that have been assessed by the International Union for Conservation of Nature's Red List of Ecosystems as "threatened," 25 hotspots for the ecological conservation of soils (Guerra et al., 2022.26), irrecoverable carbon, <sup>27</sup> and Critical Natural Assets identified as the 30% of global land area that is needed to provide 90% of the total current magnitude of 14 different types of nature's contributions to people (Chaplin-Kramer et al., 2022<sup>28</sup>). For a detailed description of these layers please see the Natural Lands Map technical documentation.

Core Natural Lands prioritization does not apply to producers, site owners, or site operators. It is expected that this stage of the value chain does not have data gaps related to the location of operations or production units. Producers of commodities listed in Annex 1a (global conversion- and regional conversion-driving commodities) must eliminate conversion of natural ecosystems, including forests, by 2025. Site owners and site operators of other business sectors required to set a no-conversion target will similarly be required to eliminate natural ecosystem conversion by 2025.

Core Natural Lands prioritization applies to sourcing of commodities listed in the global - and regional conversiondriving commodity/activity list in Annex 1a. For companies sourcing any of these commodities, a Core Natural Lands prioritization must be applied to the No Conversion of Natural Ecosystems target. Please note that this prioritization step is separate from and additional to the spatial prioritization companies complete in Step 2.

Sourcing from producers and from first point of aggregation of any of the Annex 1a commodities will require 100% conversion-free of Core Natural Lands geographies by 2025.

For sourcing from downstream the first point of aggregation of global conversion-driving commodities (Annex 1a), companies are required to eliminate ecosystem conversion from 80% of these volumes associated with Core Natural Lands by 2025 and 100% by 2027.

For sourcing from downstream the first point of aggregation of regional conversion-driving commodities (Annex 1a), 80% of volumes must be conversion-free by 2027 and 100% of volumes associated with Core Natural Lands must be conversion-free by 2030.

It is important here to remember that areas identified as "natural" in the SBTN Natural Lands Map represent a continuum of "natural ecosystems" based on the AFi definition of natural ecosystems. This includes "pristine" lands, regenerated ecosystems, managed natural land, and partially degraded areas that maintain many characteristics of natural ecosystems. As such, a no-conversion target focuses on maintaining existing land use and

<sup>24</sup> Allan, J.R., Possingham, H.P., Atkinson, S.C., Waldron, A., Di Marco, M., Butchart, S.H.M., et al. (2022). The minimum land area requiring conservation attention to safeguard biodiversity. Science, 376, 1094-1101. https://datadryad.org/stash/dataset/doi:10.5061%2Fdryad.qfttdzok3 CC0 1.0 Universal

Public Domain Dedication license.

Threatened includes ecosystems classified as "Vulnerable", "Endangered", or "Critically Endangered". While Red List of Ecosystem assessments are not yet global in coverage, they provide an additional buffer against the conversion of threatened ecosystems for those areas that have been assessed. See

<sup>26</sup> Guerra, C.A., Berdugo, M., Eldridge, D.J., Eisenhauer, N., Singh, B.K., Cui, H., et al. (2022). Global hotspots for soil nature conservation. Nature, 610,

<sup>&</sup>lt;sup>27</sup> Noon, M.L., Goldstein, A., Ledezma, J.C. et al. Mapping the irrecoverable carbon in Earth's ecosystems. Nat Sustain 5, 37–46 (2022).

https://doi.org/10.1038/s41893-021-00803-6

28 Chaplin-Kramer, R., Neugarten, R.A., Sharp, R.P. et al. Mapping the planet's critical natural assets. Nat Ecol Evol 7, 51-61 (2023). https://doi.org/10.1038/s41559-022-01934-5

land cover—which may span many different uses. Core Natural Lands highlight that existing natural land cover and its representative ecological productivity should remain intact. However, as better data become available, and degradation can be better defined as part of landscape initiatives in the Landscape Engagement target, the natural land classification will become more refined, adding greater clarity to the natural/non-natural designation—especially for non-forest ecosystems.

Of direct relevance to Core Natural Lands is the inclusion of all natural forests since many companies have existing deforestation-free commitments with a 2025 target date, which is also a requirement for SBTi FLAG climate targets. Natural forest that is converted to plantation forests is considered as conversion for the purpose of this guidance, aligning with the Greenhouse Gas Protocol Land Sector and Removals Guidance.

[Additional step-by-step guidance will be provided on the steps involved in using the Natural Lands Map to identify Core Natural Lands areas in the final version]



Figure 6: Delineation of the areas representing core natural lands for use in the No Conversion of Natural Ecosystems Target.

Note: Data at this global scale obscure the variability of data at finer scales. The delineation of the areas that comprise Core Natural Lands is based on several datasets and analyses that provide a way to better understand the priority of different areas of natural ecosystems for no conversion. In this regard, Core Natural Lands will always be a subset of the SBTN Natural Lands Map.

#### 1.3. Accounting for conversion of natural ecosystems

This section provides guidance on how companies must or should account for conversion.

The following guidelines on accounting are informed by AFi's guidance and adapted to the scope of this target-setting methodology.

The term "land use change" (LUC) is kept here in alignment with the GHGP's accounting guidance but is synonymous with "conversion" and "terrestrial ecosystem change".

To effectively set and achieve targets to end deforestation and conversion from operations and supply chains, companies <u>must</u> measure and account for LUC in credible and consistent ways. This process is also key to accounting for LUC emissions in setting SBTi FLAG targets. After having completed the accounting exercise, companies will then use the SBTN Natural Lands Map to understand which portion of LUC constitutes conversion of natural ecosystems.

#### 1.3.1. Land Use Change - Scale

Land use change <u>may</u> be assessed based on production unit-level information for direct operations and/or estimated based on the attribution of LUC occurring at the level of the sourcing area for upstream activities.

The parallel processes for calculating LUC emissions are called direct (dLUC) and statistical land use change (sLUC), respectively (see Chapter 7 of the Greenhouse Gas Protocol Land Sector and Removals Guidance).

Box 6: Information on traceability from the latest AFJ guidance

For companies that purchase agricultural or forestry commodities, traceability is necessary to determine the origin of the materials in their supply chains and ascertain when land-use change (LUC) took place in these locations of origin. Traceability may be facilitated by internal company systems, business-to-business disclosure by suppliers, third-party certification programs, or other methods for attaching information about origins to product volumes. Traceability to the production unit of origin is preferable in most cases and allows for the highest level of supply chain control and the most precise LUC accounting. However, recognizing that full traceability to production units is not always available, and that in some contexts a sourcing area or jurisdiction may be the most relevant scale for managing deforestation and conversion risks, this guide also explains how deforestation/conversion and associated emissions can be estimated at an area level.

The determination of the appropriate scale of analysis will largely depend on the ability of the company to trace products through the supply chain to their origin, as well as the extent to which that origin is associated with risk of deforestation or ecosystem conversion and the appropriate scale of management given the context of production and sourcing.

There are three primary scales at which LUC can be assessed:

#### 1. Traceability to the production unit of origin

- This means that companies are able to trace commodity volumes to specific mapped production units (e.g., farms, ranches, mines, fields, plantations, forest management units).
- AFi defines a production unit as a discrete land area on which a producer cultivates crops, manages timber, or raises livestock. In the context of this guidance, the understanding of production units is expanded to the extraction sites of hard commodities listed in Annex 1a.
- A production unit will generally be a contiguous land area or proximate group of plots managed by the same owner, regardless of any internal subdivisions.
- Production units should be demarcated by georeferenced boundaries (i.e., polygons), with the exception of small sites (e.g., less than 10 ha), for which one point coordinate at the geographic center of the production and a circular buffer around the point that represents 10 hectares will be sufficient. The same approach explained for production units can be used for project sites (e.g., mining sites, construction sites).

#### 2. Traceability to the sourcing area

- This means that products are traceable to a known area or region where the material was produced or extracted, but that the specific production unit of origin is not known.
- Sourcing area-level boundaries could include a sourcing radius from a first point of collection or processing facility (e.g., a radius from a palm oil mill), a defined production landscape (e.g., the area covered by a smallholder cooperative), or a subnational jurisdiction (e.g., municipality).

#### 3. Limited or no current traceability

This means that products can currently only be traced to a country of origin or that the origin of
products is unknown.

Table 8: Appropriate measures of land-use change and associated emissions

Level of traceability and monitoring	Position in the supply chain	Unit of analysis		hods and metrics or:
			Deforestation and conversion (disaggregated by commodity)	Emissions from land use change
Production Unit	Own operations (Scope 1 emissions)	Own farms/ plantations	Hectares of deforestation or conversion in operations since cut- off date	Scope 1 dLuC (tons CO₂ equivalent)
			% of total hectares owned or managed that this represents	
	Supply chain (scope 3 emissions)	Known supply chain farms/plantations	Hectares of deforestation or conversion on production units in supply chain since cut- off date	Scope 3 dLuC (tons CO₂ equivalent)
			% of totally hectares on known farms that this represents	
Sourcing area	Supply chain (scope 3 emissions)	Known sourcing (e.g., mill sourcing radius, production landscapes, or subnational jurisdictions)	Hectares of natural ecosystem conversion in sourcing areas since cut-off date that may be attributed to the company	Scope 3 sLuC (tons CO₂ equivalent)
	Supply chain (scope 3 emissions)	Country of origin	Volume of materials (and proportion of total sourced from each country')	-
		Unknown origin	Volume of materials (and proportion of total sourced for which region is unknown*)	<del>-</del>

<sup>\*</sup>Where there is limited to no traceability, hectares of deforestation and conversion cannot be estimated. Source: Accountability Framework Initiative.

#### 1.3.2. Land Use Change - at production unit level

Monitoring conversion change at the level of production units (e.g., farms, ranches, mines, fields, plantations, forest management units) provides the greatest amount of precision about the impact of commodities in company operations and supply chains. It is the best way to determine whether products are linked to recent deforestation or conversion.

When accounting for deforestation and conversion at the site level, all conversion in the production unit that has occurred since the cut-off date (for deforestation/conversion) or during the assessment period (for LUC emissions) <u>must</u> be included, regardless of the current use of that land (i.e., whether it is used to produce the commodity of interest, to produce another commodity, has not yet been used to produce a commodity, or is not currently being used for production).

#### 1.3.3. Land Use Change - at sourcing area level

Accounting for deforestation and conversion associated with commodities at the scale of a sourcing area <u>may</u> be appropriate in a range of circumstances, including when:

- Companies do not yet have physical traceability to the production unit level.
- Sourcing area is the most relevant scale for managing deforestation and conversion risk.
- Companies source from jurisdictions or landscapes where it can be shown that there has been no recent conversion.

When allocating LUC at an area level to specific commodity volumes, all LUC related to agriculture (for crop or livestock products), forestry (for forest products), and hard commodities for relevant sectors must be included in the analysis. Consideration of all commodity-related LUC allows companies and others to best account for varied LUC trajectories or indirect LUC pressures, providing an appropriately conservative approach to allocation.

The GHGP provides two recommended approaches for allocating LUC in a given area (see AFi guidance.<sup>29</sup> and Chapters 7 and 17 of the Greenhouse Gas Protocol Land Sector and Removals Guidance.<sup>30</sup>):

- 1. Allocation based on land footprint.
- 2. Allocation based on commodity expansion.

In all cases, the method and data sources used to allocate LUC and associated emissions to products within a sourcing area <u>must</u> be clearly disclosed.

Please consult Annex 1c Accounting for land use change at the level of production unit for additional information on accounting.

#### 1.3.4. How to assess compliance with target requirements

Detailed guidance on the implementation of actions to achieve targets will be released by SBTN as guidance on Step 4: Act and Step 5: Track. This section provides a brief anticipation of how companies can assess their progress toward deforestation- and conversion-free status of sourced commodities.

Building on the Accountability Framework's <u>Operational Guidance on Supply Chain Management</u>, companies can assess the deforestation – and conversion – free status of the commodities they source by:

- 1. Tracing commodities back to the production or processing units of origin and ensuring that conversion events did not occur after the relevant cut-off date.
- 2. Tracing commodities back to an intermediate supplier that itself has effective control mechanisms in place and can demonstrate the ability to trace its supplier to the production or processing units of origin and can demonstrate compliance with target requirements.
- 3. Utilizing credible assurance systems (e.g., credible certification systems based on physical chain of custody systems) capable of linking raw material supplies with production units in compliance with target requirements.
- 4. Tracing materials to jurisdictions or landscapes where it has been demonstrated that conversion did not occur after the relevant cut-off date.

20

<sup>&</sup>lt;sup>29</sup> https://accountability-framework.org/

<sup>30</sup> https://ghgprotocol.org/land-sector-and-removals-guidance

Table 9: No Conversion of Natural Ecosystems: target-setting guidance for direct operations and sourcing companies

No Conversion of Natural Ecosystems target setting			
Stage of value chain	How to account for conversion in the value chain	Options available to meet target requirements	
Direct operations  Coverage:  All production units and project sites with a no- conversion target.	Account for conversion at the level of production unit.  Producers of conversion-driving commodities (Annex 1) and companies owning and managing mines and project sites must account for natural ecosystem conversion at the production unit/project site.  Conversion must be accounted for starting from the cut-off date to the year before submitting the target for validation.	The target is met when direct operations are conversion-free (at the latest by 2025; see Table 6) AND All conversion occurred after cut-off date is remediated. Conversion must not occur after target date (i.e., after 2025). If conversion occurs, a company will not be in compliance with No Conversion target.	
Sourcing from producers or first point of aggregation	Account for conversion at the level of production unit or sourcing areas known to be in the company's supply chain.  Companies directly sourcing conversion-	The target is met when sourcing from producers and from first point of aggregation are deforestation- and conversion-free.  All volumes must meet the requirements by target dates	
Coverage: All volumes sourced of material high- impact	driving commodities (Annex 1) must account for natural ecosystem conversion at the production unit/project site or at the sourcing area levels.  Conversion must be accounted for	(see Table 6).  Directly join or support producers in their remediation efforts from converted natural lands after the cut-off date(s).  Suppliers providing non-compliant volumes must be	
commodities with a no- conversion target.	starting from the relevant cut-off date(s).	engaged in and following time-bound improvement plans to ensure that further conversion will not occur, as well as to remediate past conversion as appropriate.	
Sourcing from downstream first point of aggregation	Companies are recommended to account for conversion at the level of production unit or sourcing areas.	The target is met when sourcing is deforestation- and conversion-free.	
Coverage: All volumes sourced of material high- impact commodities with a no- conversion target	Companies sourcing conversion-driving commodities (Annex 1) are recommended to account for natural ecosystem conversion at the production unit/project site or at the sourcing area levels (for all volumes traceable).  Conversion should be accounted for starting from the relevant cut-off date(s).	All volumes must meet the requirements by target dates (see Table 6) Suppliers providing non-compliant volumes must be engaged in and following time-bound improvement plans to ensure that further conversion will not occur.	

#### Remediation of post-cut-off date(s) conversion

Please note that while accounting for conversion is required for target validation, the remediation of conversion post cut-off date(s) is part of Step 4: Act, hence companies can start the remediation process after target validation.

SBTN Land is currently developing a cross-sectoral common approach to remediation of conversion of natural lands on the basis of the Accountability Framework's <u>Restoration and Compensation Guidance</u>.

During the pilot of Land targets Version 0.3, SBTN Land and partners will collaborate with the SBTN Target Validation Team and the piloting companies to define target requirements regarding remediation.

#### 1.4. Target validation and disclosure

To begin the target validation process, companies *must* submit:

- ISIC sector classification(s) describing their direct operations and upstream activities.
- Data required in section ii, "Data requirements to set Land targets".
- Accounting of conversion between the cut-off date and the year before targets are submitted (e.g., 2020–2023) disaggregated by ecosystem type.

SBTN is assessing reporting requirements for companies that will set a No Conversion of Natural Ecosystems target, which will be defined in the SBTN Step 5's upcoming guidance.

In the interim, and in alignment with AFi, this guidance recommends that companies disclose the above information by using the CDP's forests questionnaire.<sup>31</sup> and by following the Global Reporting Initiative's Agriculture, Aquaculture, and Fisheries Sector Standard..<sup>32</sup>

The suggested reporting requirements are:

- Deforestation and conversion footprint in their operations disaggregated by ecosystem type.
- Commodity volumes in their supply chains, disaggregated per level of traceability as follows:
  - o Traceable to production unit
  - o Traceable to sourcing area/jurisdiction/subnational level
  - o Traceable to country of origin
  - o Not yet traceable
- For all volumes, the percentage that is assessed to be deforestation- and conversion-free must be indicated.
- For companies that must comply with IFC PS6 and associated hard commodities listed in Annex 1a, reporting will include their completed and ongoing PS6 processes and progress (as outlined in section ii).

#### 1.5. Template statement for No Conversion of Natural Ecosystems target

No Conversion of Natural Ecosystems targets will be stated in the format illustrated in Box 7.

Box 7: Formulation of No Conversion of Natural Ecosystems target

#### Direct operations

[Company name] will have zero conversion of natural ecosystems by [target year], compared with a 2020\* baseline.

[Company name] will remediate all past conversion occurring between 2020\* and [target vear].

Both targets are required.

#### Upstream (sourcing from producers or first point of aggregation)

[Company name] will source 100% of volumes of commodities (Annex 1a Global or regional conversion-driving commodities) from areas known to be conversion-free from 2020\*.

[Company name] will remediate all past conversion occurring between 2020\* and [target year] (associated with its share of volumes sourced).

Both targets are required.

### Upstream (sourcing from companies downstream of the first point of aggregation)

[Company name] will source 100% of volumes of commodities (Annex 1a Global or regional conversion-driving commodities) from areas known to be conversion-free from 2020.\*

\*Or other earlier cut-off dates (e.g., regional or sectoral cut-off dates).

<sup>&</sup>lt;sup>31</sup> https://guidance.cdp.net/en/guidance?cid=31&ctype=theme&idtype=ThemeID&incchild=1&microsite=0&otype=Guidance&tags=TAG-646%2CTAG-600%2CTAG-600

<sup>&</sup>lt;sup>32</sup> https://www.globalreporting.org/standards/standards-development/sector-standard-for-agriculture-aquaculture-and-fishing/

#### 1.6. Why is the No Conversion target needed?

The contributions of natural ecosystems are critical to planetary and human health. They provide protection, livelihoods, materials, food, fresh water, and a sense of cultural identity to billions of people, including Indigenous Peoples, local communities, and many others..<sup>33, 34</sup> They store vast quantities of carbon. Forests alone provide habitats for about 80% of amphibian species, 75% of bird species, and 68% of mammal species.35

Yet humans have converted between one third and one half of habitable land for crop and livestock production, undermining these critical ecosystem services on which we rely. 36 Deforestation and land degradation cost as much as US\$6.3 trillion a year through their impact on forest and agricultural productivity. <sup>37</sup> In sub-Saharan Africa, over two thirds of productive land is degraded, compromising its capacity to support people and nature and undermining the livelihoods of at least 450 million people. 38

The conversion and degradation of forest land has been given significant attention via dedicated initiatives and private sector commitments to end deforestation. Over one third of forests has been lost globally due to deforestation since it first became a pervasive threat in temperate zones between the 18th and 20th centuries, and the problem has drastically increased in the tropics over the past 50 years (Hansen et al., 2013; Haddad et al., 2015).

Since 2010, the global net loss of forests is estimated to be  $4.7\,\mathrm{Mha}$  per year.  $^{39}\,\mathrm{The}$  rates of tropical deforestation are now particularly dire: they are estimated to account for more than 97% of global deforestation in the past century and more than 90% of global deforestation between 2000 and 2018. 40, 41 Across the tropics, 90% of recent deforestation has been driven by agriculture, the majority of which is caused by seven commodities: cattle, palm oil, soy, cocoa, rubber, coffee, and plantation wood fiber, with cattle having by far the largest impact. 42

Less attention has been given to the loss of non-forest natural ecosystems, although they too are critically important. Non-forest ecosystems are suffering conversion rates as high or higher than those of forests. 43

For example, natural grasslands—which hold high levels of biological diversity, are crucial for the mitigation of climate change, and provide significant value to people—are among the most threatened ecosystems in the world. 44 Efforts toward avoiding the conversion of forests should be broadened to incorporate the conservation of nonforest natural ecosystems, 45 and this guidance walks that path.

Table 10: Amount of conversion of global ecosystems, grouped by their vegetation/land cover attribute.46

Vegetation/land cover	Current (actual) area (thousand ha)	Converted (potential) area (thousand ha)	Conversion (%)
Forestlands	4.377.500	1,501,203	25.5
Shrublands	1,632,918	202,040	11
Grasslands	1,267,528	891,752	41.3
Sparsely or non-vegetated	2,967,203	58,316	1.9
Snow and ice	228,479	10	0.005

For additional information on the importance of natural ecosystems and for the scientific evidence supporting the choice of the no-conversion target, please refer to the supplementary material.

47

<sup>33</sup> Beatty, C.R., Stevenson, M., Pacheco, P., Terrana, A., Folse, M., and Cody, A. 2022. The Vitality of Forests: Illustrating the Evidence Connecting Forests and Human Health. World Wildlife Fund, Washington, DC, United States

<sup>34</sup> Chaplin-Kramer et al.: Chaplin-Kramer, Rebecca, Rachel A. Neugarten, Richard P. Sharp, Pamela M. Collins, Stephen Polasky, David Hole, Richard Schuster, et al. "Mapping the Planet's Critical Natural Assets." Nature Ecology & Evolution, November 28, 2022, 1–11. https://doi.org/10.1038/s41559-

<sup>5025 (1994) 37</sup> https://www.fao.org/3/cb936oen/cb936oen.pdf
50 https://www.fao.org/food-agriculture-statistics/en/
51 Sutton, P.C., S. Anderson, R. Costanza, and I. Kubiszewski. 2016. "The Ecological Economics of Land Degradation: Impacts on Ecosystem Service Values." Ecological Economics 129: 182–192.

\*\* UNEP. 2015. The Economics of Land Degradation in Africa. Bonn: ELD Initiative. Available online at: https://www.nmbu.no/sites/default/files/pdfattachments/eld-unep-report\_05\_web\_b-72dpi\_1.pdf

<sup>39</sup> https://www.fao.org/3/ca8642en/ca8642en.pdf 40 https://research.wri.org/gfr/latest-analysis-deforestation-trends

<sup>41</sup> https://www.fao.org/3/cb9360en/cb9360en.pdf

<sup>&</sup>lt;sup>42</sup> Pendrill, F., Gardner, T. A., Meyfroidt, P., Persson, U. M., Adams, J., Azevedo, T., ... & West, C. (2022). Disentangling the numbers behind agriculturedriven tropical deforestation. Science, 377(6611), eabm9267.

43 https://www.sciencedirect.com/science/article/pii/S2351989419307231

Lark, T. J. (2020). Protecting our prairies: Research and policy actions for conserving America's grasslands. Land Use Policy, 97, 104727.

<sup>\*\*</sup>Gonçalves-Souza, D., Verburg, P.H. & Dobrovolski, R. (2020). Habitat loss, extinction predictability and conservation efforts in the terrestrial ecoregions. Biological Conservation, 246, 108579.

<sup>46</sup> https://www.sciencedirect.com/science/article/pii/S2351989419307231

## Target 2: Land Footprint Reduction

This chapter of the SBTN Land Guidance sets out:

- 1. The details of the Land Footprint Reduction target.
- 2. How companies will set the target.
- 3. How companies will account for and communicate about land footprint reduction.
- 4. Technical annexes and supplementary material articulating the scientific bases of the target and other supporting materials.

#### 2.1. What is the Land Footprint Reduction target?

Given the need to free up significant amounts of land for natural ecosystem restoration, the Land Footprint Reduction target works to incentivize companies that produce or source agricultural products (e.g., food, animal feed, fibers, bioenergy feedstocks) to reduce the amount of agricultural land needed to produce the products in their value chain over time. The scientific basis of this target, including the focus specifically on agricultural land, is articulated in the <a href="mailto:supplementary materials">supplementary materials</a> for this target.

"Land footprint".<sup>47</sup> for the purpose of this target refers to the amount of agricultural land required per year to produce the products produced or sourced by a company (reported in hectares per year). It does not necessarily include all land owned or controlled by companies. Agricultural lands that are not attributable to direct operations or upstream value chain activities should not be counted within the Land Footprint Reduction target and thus reductions cannot be applied to extensive land holdings held in reserve.

There are two methods for setting a Land Footprint Reduction target: the absolute reduction approach and the intensity reduction approach. SBTN provides a decision tree in section i and supplementary information in Annex 2a to support companies in choosing which approach to follow.

As a safeguard to ensure that smaller companies producing less-land-intensive products are able to grow their market share, SBTN only requires companies over a certain size (measured via full-time-equivalent (FTE) employees or by land footprint in hectares) to set a Land Footprint Reduction target. See section i, "How to determine if you must set Target 2" in the Introduction for information on which companies are required to set a Land Footprint Reduction target.

Given the fact that companies will not necessarily have ownership rights over any land freed up through their Land Footprint Reduction target, SBTN does not require companies to necessarily restore that land. Instead, the mechanism for driving restoration linked to this target is through the Landscape Engagement target (see Chapter 3) which will always be paired with a Land Footprint Reduction target.

#### 2.2. How to set a Land Footprint Reduction target

All companies required to set a Land Footprint Reduction target must follow the procedure below to identify target requirements and prepare all required materials to be submitted for target validation.

Note on Step 2: Interpret & Prioritize – All locations and activities within the target boundary must be included to avoid leakage among locations. It is recommended that companies follow the prioritization approach of Step 2 to guide the implementation and achievement of the target, but all locations must be included within the scope in the first year that targets are set.

#### 1. Calculate baseline agricultural land footprint

• The company calculates its baseline agricultural land footprint following the process explained in the SBTN Technical Guidance for Steps 1 and 2 (sections 3.1-3.2), and in the Greenhouse Gas Protocol Land Sector and Removals Guidance (in the draft version for pilot testing and review, this can be found in sections 7.3 and 17.3 on "land occupation"). The baseline calculation method is summarized below.

#### 2. Select a method for the allocation of land footprint reduction

- The company determines which of two target setting approaches to use:
  - a. Absolute land footprint reduction approach
  - b. Intensity land footprint reduction approach

#### 3. Calculate the Land Footprint Reduction target

- The company uses the following information to calculate its percentage reduction target:
  - o Preferred reduction approach (absolute or intensity)
  - o Base year and target year

#### 4. Target validation

-

<sup>&</sup>lt;sup>47</sup> We use "land footprint" interchangeably with agricultural "land occupation" as defined by life cycle assessment approaches. The land footprint refers to the portions of a company's "terrestrial ecosystem use" (as per the SBTN Technical Guidance for Steps 1 and 2) that are working agricultural lands.

• The company submits its data for target validation (see section 2.3). Once the target is approved, the company can make a public statement as per the SBTN claims guidance.

#### 2.2.1. Calculate baseline agricultural land footprint

This target applies to all agricultural land (cropland and land under permanent meadows and pastures) used to produce the products produced or sourced by a company (Figure 7).

#### Components of Agricultural Land in FAOSTAT

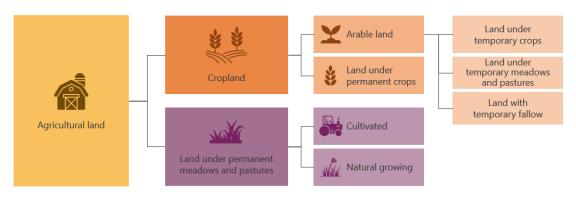


Figure 7: Components of Agricultural Land in FAOSTAT.

Source of the figure: Land statistics and indicators: Global, regional and country trends, 2000-2020. FAO 2022.

The process to calculate a company's agricultural land footprint (whether to set a baseline or an updated annual inventory) is described in the SBTN Technical Guidance for Steps 1 (section 3), and in the Greenhouse Gas Protocol Land Sector and Removals Guidance (in the draft version for pilot testing and review, this can be found in sections 7.3 and 17.3 on "land occupation").

To calculate baseline agricultural land footprint, companies <u>may</u> collect spatial or statistical data as follows:

- For purchasing companies with an upstream agricultural land footprint: statistical (non-spatial) data on quantities of land-based products sourced, locations (e.g., countries and/or subnational jurisdictions) if known, and yield (output per hectare) of each product for each location.
- For producing companies with an agricultural land footprint in direct operations: statistical (non-spatial) data on quantities of land-based products produced, and statistical or spatial data allowing for calculation of total surface area of working lands producing those products.
- When using statistical data with quantities of products produced or sourced (e.g., in metric tons), companies can use the simple equation of:

```
Quantity of product in metric tons
Yield of that product in metric tons per hectare per year = Land footprint (ha)
```

for each product. Companies would sum all estimates across all products to have their complete land footprint "inventory" (GHGP forthcoming, Equation 17.12).

 When using spatial data, companies should sum the hectares in all their active agricultural production areas to estimate total land footprint.

When using statistical data, following the GHGP guidance, companies <u>should</u> use the most spatially explicit data available for each commodity produced or purchased, and seek to improve traceability and data quality over time.

If a product's origin is not yet known, a default assumption (e.g., production assumed to be from the same world region as company headquarters) <u>may</u> be used to select the appropriate yield data if well justified to SBTN.

When estimating land footprint of purchased mixed products, companies <u>should</u> either try to back-calculate the amounts of raw products for the purpose of estimating land footprint (e.g., using product formulation or recipe data) or use reasonable assumptions to simplify the exercise without unduly sacrificing accuracy (e.g., categorizing each mixed product according to its primary ingredient or its top three ingredients). Because estimating land

footprint using statistical data can never be perfect, emphasis <u>should</u> be given to estimating the land footprint related to products containing high-impact commodities (e.g., meat stews versus vegetable-based condiments).

Companies  $\underline{may}$  refer to the Step 1 Toolbox and the Greenhouse Gas Protocol Land Sector and Removals Guidance (in the draft for pilot testing this can be found in section 17.3) for lists of tools and databases that include yields (in tons/hectare/year) and/or land occupation factors (essentially the reciprocal of yields, in square meter-year  $(m_2a)$ ) that can be used when companies have statistical activity data.

#### 2.2.2. Select a method for the allocation of Land Footprint Reduction

There are two methods for setting a Land Footprint Reduction target: the absolute reduction approach and the intensity reduction approach (see Table 11). Absolute and intensity targets each have advantages and disadvantages.

Table 11: Absolute and intensity approaches to Land Footprint Reduction

# Absolute land footprint reduction target Intensity land footprint reduction target Companies reduce their absolute land footprint at a linear rate of 0.35% per year compared to the base year. Companies reduce the land footprint per kg of agricultural products produced at a linear rate of 1% per year compared

to the base year.

Absolute targets can be simpler to calculate and communicate and are more likely to result in global absolute agricultural footprint reductions at the scale required. However, they can limit smaller companies that produce or purchase land-efficient products gaining market share by constricting their ability to grow.

Intensity targets, on the other hand, can be more complex to calculate and communicate, and do not guarantee that total agricultural land use will decline even if companies hit the targets. That said, intensity targets can be appropriate for companies that produce food by helping them set a clear target for sustainable productivity gains, and intensity targets can also be appropriate for the smaller companies mentioned above.

For both types of Land Footprint Reduction targets, there is a risk that they incentivize unsustainable types of agricultural intensification, and/or that these targets incentivize consumer companies to shift their sourcing from lower- to higher-yielding areas. Annex 2b helps companies manage trade-offs and unintended consequences through response option planning, setting of complementary environmental targets, and social safeguards.

Given the benefits and challenges with both approaches, for this version of Land targets, SBTN has left open the option for producer and consumer companies to set either type of target. However, absolute targets are recommended for large consumer companies such as retailers given their greater ability to reduce land footprint through demand-side measures such as shifting their portfolios to less-land-intensive products.

For companies where SBTN recommends either the absolute or intensity approach in the decision tree in section i, the company should consult Annex 2a to better weigh the pros and cons of each target-setting approach for their specific context. They may also consult Table 3 in the SBTi <u>FLAG guidance</u>; the "sector approach" in SBTi FLAG corresponds to the absolute approach for this target, and the "commodity approach" corresponds to the intensity approach for this target.

#### 2.2.3. Calculate the Land Footprint Reduction Target

In alignment with climate targets, for both absolute and intensity Land Footprint Reduction targets:

- The choice of base year <u>must</u> be no earlier than 2015. (The base year does not need to align with the cutoff date(s) used as the reference for assessing conversion of natural ecosystems in the No Conversion of Natural Ecosystems target.)
- SBTN Land <u>recommends</u> companies to choose a base year that is representative of the company's activity (e.g., a year greatly affected by the COVID-19 pandemic should not be chosen as a base year).
- Land Footprint Reduction targets <u>must</u> cover a minimum of 5 years and a maximum of 10 years from the date the target is submitted to the SBTN for an official validation.

Companies are encouraged to develop long-term targets (e.g., to 2050) in addition to near-term targets.

The formula for calculating the targets depending on the approach selected is shown in Table 12. See Annex 2a for the scientific justification for the reductions needed for both target approaches.

Table 12: Formula for calculating the Land Footprint Reduction target

Absolute Land Footprint Reduction target	Intensity Land Footprint Reduction target
Number of years between base year and target year * 0.35% per year	Number of years between base year and target year * 1% per year

As shown in Table 12, companies setting absolute Land Footprint Reduction targets would reduce their absolute land footprint at a linear rate of 0.35% per year, or by 3.5% by 2030, from a 2020 base year, and 10.6% by 2050 from a 2020 base year.

If a company uses the intensity approach using a 1% intensity reduction per year, it  $\underline{must}$  also express the target in absolute terms. For example, if a company has a target to reduce its agricultural land footprint intensity by 8% by 2030 from a 2022 base year, if it projects 5% growth during that time, then its absolute land footprint reduction by 2030 would be 3.4%, because 0.92 \* 1.05 = 0.966 or a 3.4% reduction from a 2022 base year.

Recalculation of baseline land footprint

Companies <u>should</u> seek to improve the quality of the data they collect over time, especially due to changes within the company. Based on such internal changes (outlined below and mirroring the GHGP), a recalculation of baseline land footprint shall take place (even while keeping the base year and target year constant). Recalculations must also take place based on any new versions of the Land targets.

Following the Greenhouse Gas Protocol, recalculation is required when the following changes occur and have a significant impact on the total land footprint calculated:

- Structural changes in the reporting organization, such as mergers, acquisitions, divestments, outsourcing, and insourcing.
- Changes in calculation methods, improvements in data accuracy, or discovery of significant errors.
- Changes in the categories or activities included in the land footprint "inventory".

Purchasing companies <u>should</u> seek to work with their current suppliers to improve performance over time, rather than shifting to more-efficient (higher-yielding) suppliers. A strategy of shifting to higher-yielding suppliers carries social risks (potentially harming livelihoods of current suppliers), and/or potentially will not affect global agricultural land demand if other buyers just switch to purchasing from the company's current suppliers. Companies should consult Annex 2b and SBTN's Stakeholder Engagement Guidance to better understand how their actions or priorities may impact local stakeholders and how they can support and facilitate right-based approaches to the implementation of the Land Footprint Reduction target.

#### 2.3. Target validation and disclosure

To begin the target validation process, companies  $\underline{\textit{must}}$  submit to SBTN:

- ISIC sector classification(s) for activities within their direct operations and upstream.
- Number of employees (FTE).
- Disclosure of agricultural land footprint (from direct operations and/or from upstream impacts) in the base year.
- Activity amounts (quantities of land-based products produced or purchased) in the base year.
- Calculation details for base year land footprint (e.g., yield estimates used and sources; spatial data used and sources; any other statistical data used and sources).
- Calculation details for Land Footprint Reduction target (e.g., number of years in the target period between base year and target year; use of 0.35% linear annual absolute reduction rate; use of 1% linear annual intensity reduction rate).
- A rationale for the choice of absolute or intensity target.
- A narrative description of their strategy and potential response options for achieving their Land Footprint
  Reduction target, including the proposed approach to addressing potential risks associated with
  unsustainable intensification (e.g., focusing on areas with opportunities to sustainably improve
  agricultural productivity, reducing food loss and waste, shifting toward less-land-intensive agricultural
  products) and unintended social consequences (e.g., prioritizing work with existing suppliers—including
  smallholders—to improve yields and productivity rather than shifting away to higher-yielding suppliers).
- Companies submitting both Land Footprint Reduction targets and Landscape Engagement targets are
  required to submit information to the SBTN Target Validation Team that specifies whether and how
  locations and/or commodities prioritized for Land Footprint Reduction overlap with landscapes selected
  for the Landscape Engagement target. As noted above, given the fact that companies will not always have

ownership rights over any land freed up through the Land Footprint Reduction target, SBTN has not established requirements for companies to restore that land. Instead, the mechanism for driving restoration is through the Landscape Engagement target.

SBTN is assessing reporting requirements for companies that will set a Land Footprint Reduction target, which will be defined in upcoming guidance.

In the interim, in alignment with the draft Greenhouse Gas Protocol Land Sector and Removals Guidance, SBTN recommends the below list of disclosure requirements for companies tracking their agricultural land footprint (called "land occupation" in the Greenhouse Gas Protocol Land Sector and Removals Guidance) over time:

- Companies shall account for and report their agricultural land footprint on an annual basis.
- Companies *shall* apply their land footprint accounting methods consistently across their entire land footprint "inventory."
- Companies shall report agricultural land footprint of direct operations and of upstream impacts separately.
- Companies *shall* disclose the data sources, methods, and assumptions used to quantify agricultural land footprint.
- Companies *may* separate out their land footprint reporting by type of land use (e.g., cropland, pastureland), products produced or sourced, location, and/or ecoregion.

#### 2.4. Template statement for Land Footprint Reduction targets

Land Footprint Reduction targets will be stated in the following form:

Box 8: Formulation of Land Footprint Reduction target.

#### ABSOLUTE TARGET:

[Company name] commits to reduce absolute agricultural land footprint, from direct operations [and upstream impacts], [percent reduction]% by [target year] from a [base year] base year.

#### **INTENSITY TARGET:**

[Company name] commits to reduce agricultural land footprint intensity, from direct operations [and upstream impacts] [reduction]% per [unit] by [target year] from a [base year] base year. This corresponds to a % change in absolute land footprint by [target year] from the [base year] base year."

#### 2.5. Why is the Land Footprint Reduction target needed?

Expansion of agriculture, forestry, and other human land uses (e.g., mining, infrastructure) is the leading driver of natural ecosystem conversion, which in turn drives biodiversity loss and global warming and ultimately undermines the critical ecosystem services on which humans rely for protection, livelihoods, materials, food, and freshwater. 48, 49, 50

Expanding human activity at the expense of natural ecosystems and biodiversity has historically been considered a precondition for economic development. However, there is an abundance of evidence that it is both possible and necessary to halt conversion of natural ecosystems and free up hundreds of millions of hectares of agricultural land for ecosystem restoration, all while providing affordable and nutritious food for the growing global population. 51, 52, 53, 54, 55, 56 The Kunming-Montreal Global Biodiversity Framework targets, the Paris Agreement, and the Sustainable Development Goals all rely upon transformation of land systems at this scale.

SBTN Land's Target 1: No Conversion of Natural Ecosystems is therefore fundamental for delivering nature, climate, and sustainable development goals. However, it is also important to set targets to limit or decrease pressure on natural ecosystems by reducing the amount of land occupied by human activities and to free up land for ecosystem restoration. This is what the Land Footprint Reduction target seeks to achieve.

SBTN has focused this Version 0.3 Land Footprint Reduction target solely on agricultural land (including cropland and pastureland) since it is the world's largest use of land, and there is strong evidence (as summarized in Annex 2a) demonstrating the scale of reductions required in agricultural land occupation for nature and climate goals that provides a scientific basis for the target.

There is less clear evidence about the extent to which other land-intensive sectors would need to reduce their land footprints. SBTN will explore the applicability of this target-setting methodology for other major land users in Version 2.0.

All of these studies show that transformation of land systems at this scale is only possible through more efficient and sustainable use of land, driven primarily by increased agricultural productivity, reduced food loss and waste across value chains, and more circular use of natural resources, and—in higher-income regions—shifts toward healthier, more sustainable and less-land-intensive diets.

Critically, the world will need to use all of the response options to avoid unintended consequences and to manage potential trade-offs between nature, climate, and sustainable development goals. For example, the need to free up agricultural land for natural ecosystem restoration to achieve biodiversity and climate goals could either put local (or even global) food security at risk or lead to unsustainable forms of agricultural intensification that degrade land or water resources (e.g., through overuse of fertilizers and chemical inputs). Company strategies must therefore be underpinned by social and environmental safeguards and strong global and local governance. Annex 2b provides a more detailed discussion of how companies can manage trade-offs and unintended consequences through response option planning and social safeguards.

<sup>48</sup> https://www.nature.com/articles/s41467-021-22702-2

<sup>49</sup> https://www.fao.org/food-agriculture-statistics/en/

Fighes (2019): Global assessment report on biodiversity and ecosystem services of the Intergovernmental Science-Policy Platform on Biodiversity and Ecosystem Services. E. S. Brondizio, J. Settele, S. Díaz, and H. T. Ngo (editors). IPBES secretariat, Bonn, Germany. 1148 pages. <a href="https://doi.org/10.5281/zenodo.3831673">https://doi.org/10.5281/zenodo.3831673</a>
Interstylvany incomplete the properties of the Intergovernments of the Interpolice of the Interpolic

https://www.ipcs.org/uoi/abs/10/08/summary-for-policymakers-of-ipcc-special-report-on-global-warming-of-1-5c-approved-by-governments/
https://research.wri.org/sites/default/files/2019-07/creating-sustainable-food-future\_2\_5.pdf

<sup>54</sup> https://www.foodandlandusecoalition.org/wp-content/uploads/2019/09/FOLU-GrowingBetter-GlobalReport.pdf

<sup>55</sup> https://onlinelibrary.wiley.com/doi/full/10.1111/gcb.15873

<sup>56</sup> https://www.nature.com/articles/s41586-020-2705-y

# Target 3: Landscape Engagement

This chapter of the SBTN Land Guidance sets out:

- Information on what is the Landscape Engagement target.
- Information on how to set, report, and communicate on landscape engagement.
- Technical annexes and supplementary material articulating the scientific bases of the target and other supporting materials.

#### 3.1. What is a Landscape Engagement target?

The intention of landscape engagement is to enable regenerative, restorative, and transformational actions in landscapes that are relevant for a company's operations and supply chains. The third Land target therefore complements Target 1 and Target 2, which are focused on avoiding and reduction of impacts. This trio of Land targets incentivizes actions that span all categories of the SBTN AR3T Framework. Section 3.2.5, "Relationship with other land, climate, and freshwater targets" presents a more detailed overview of the interconnection that exists between the three Land targets, and with climate and freshwater science-based targets.<sup>57</sup>.

The importance of landscape-scale engagement is that it allows for the consideration of multiple objectives of multiple stakeholders, including nature. Since most landscapes that are material to a company involve a matrix of different working and natural land cover and use, a landscape-scale engagement helps to determine larger-scale impacts and dependencies among land use types and the stakeholders (including nature) that rely on natural resources or processes. Working at the landscape scale to understand the landscape condition, constraints, and trajectory is the prevailing approach to a theory of change that will allow for a safe and just future for humanity and nature.

While all the targets included in the current version of this guidance will evolve based on the more-refined methods of the next version of science-based targets for land (Version 2.0), the Landscape Engagement target will evolve to include much greater specificity for companies in directing actions considering place-based characteristics. The Landscape Engagement target allows companies to make progress now on the next version of the Land targets.

Future versions will include quantitative metrics for selected land extent and condition indicators that will be regionally emergent and relevant. For each of the indicators of land condition, SBTN will identify spatially explicit, place-based thresholds that will provide the scientific basis on which companies will set locally and globally relevant Land targets.

While the development of this science continues, the current Landscape Engagement target is focused on company commitment in landscapes linked to their direct operations or supply chains that will result in a substantial increase in ecological and social benefits, while creating the enabling environment for achieving these goals. The current Landscape Engagement target uses existing landscape initiatives as a vehicle to guide the implementation of corporate actions that must be deployed collectively and at scale to support corporate Landscape Engagement targets. The urgency of biodiversity loss and land degradation, and the need for collective action at a landscape scale, now outweighs the importance of precise measurement in the interim.

For this reason, the Landscape Engagement target is broad by design and encompasses a variety of potential actions that companies and other stakeholders can implement for achieving holistic, multi-objective environmental, biodiversity, and social outcomes.

The Landscape Engagement target requires companies to:

- Engage in either
  - One landscape initiative that is equivalent to a 10% coverage of the company's estimated land impact area footprint.
    - The 10% coverage is recommended following the SBTN Step 2 Guidance, which recommends companies to use the outcome of their land use target boundary rankings (combined with biodiversity) and to address the top 10% of areas within the target boundaries for land use or change and/or soil pollution
    - The prioritized list of Step 2 should include, for each target boundary, sites that cover at least 10% of the total direct operations and upstream target boundaries (respectively).
    - Two landscape initiatives, regardless of their size, in materially relevant landscapes.
- 2. Select landscapes following the three approaches to selection of material landscapes listed in section 3.2.1.
- Evaluate the prioritized landscape initiatives ensuring that these initiatives comply with the minimum criteria for validated landscape initiatives identified in section 3.2.3.
- Calculate the baseline status of ecological and social conditions in the selected landscapes using the list of potential metrics listed in section 3.3.1.
- Commit to a substantial improvement of the ecological and social condition and metrics of the landscape.
- Develop an action plan for engagement in the landscape(s).

<sup>77</sup> The landscape engagement target requires elements that are fully compatible and complementary with the LEAP approach and guidance of the TNFD. Nature target setting is a step in the LEAP process and TNFD recommends Science-based Targets for Nature where applicable. Critically, the SBTN Landscape engagement target-setting is a means for companies to go beyond assessment and implement their learnings from the LEAP process, to act on the risks and opportunities identified and track impacts and improvements at landscape scale—beyond their individual supply chains. Furthermore, landscape engagement can help companies going through the LEAP assessment process as it enables access to existing data from monitoring and information landscape systems, identifies best practices for targeted landscapes, and builds upon previously established conservation/restoration efforts.

For companies that are already investing in landscape initiatives, landscape engagement may provide a simplified, integrated framework for quantifying and recognizing such contributions. However, the extent to which existing company actions within landscape initiatives contribute toward their science-based target depends first on their materiality to the landscape. Actions taken in landscapes that are not materially relevant to a company cannot satisfy the requirements of the Landscape Engagement target.

Additional guidance for companies on what constitutes a landscape investment or action that could be recognized by SBTN is provided by ISEAL and outlines that the landscape investment or action:

- 1. Addresses critical sustainability issues in the landscape and contributes to agreed landscape goals.
- 2. Aims to have impacts beyond individual supply chains.
- 3. Includes support to multi-stakeholder landscape coordination processes.
- 4. Is embedded in collective action plans, ensuring complementarity with other activities and interventions in the landscape.
- Contributes to broader systems level change, helping to create the enabling conditions for achieving agreed landscape goals.

Therefore, companies that are already involved in selected landscape initiatives must demonstrate both the materiality and quality of landscape initiatives in which they are currently engaged as well as the minimum land impact area coverage. It is also important that a commitment to Landscape Engagement under SBTN represents an acceleration of ambition, not only a recognition of the existing engagement of companies in landscape initiatives. Here, demonstrating additionality is also key, but not prescriptive, such that increased engagements in existing material landscapes would likely qualify.

When landscape initiatives are not present in any of the prioritized locations or they do not meet the criteria laid out in section 3.2.3, "Criteria for validated landscape initiatives", a company can either present an action plan and engage existing landscape initiatives for achieving compliance against the criteria and working toward an improvement plan along the Maturity Matrix (see section 3.2.2, "Screening of landscape readiness".) or they can develop new landscape initiatives following the principles laid out by ISEAL.

#### Social, human, land rights

All actions proposed within a landscape initiative must adhere to social safeguards and follow best practices with respect to human rights and the recognition of Indigenous Peoples and other impacted/affected stakeholders. Companies must, for example, respect the rights of Indigenous Peoples to Free, Prior, and Informed Consent and engage with stakeholders as equals rather than only as beneficiaries. Companies engaged in science-based targets must attempt to include all relevant stakeholders in the process, since the respect for human rights and effective and informed participation is crucial for any landscape initiative's success (see also Proforest, 2023). For additional guidance please see SBTN's Stakeholder Engagement Guidance.

SBTN also recognizes that ambitious land targets may bring with them risks of limiting vulnerable producers' and smallholders' opportunities to benefit from corporate supply chains and associated resources. For this reason, it is important that desired conservation/regeneration outcomes and the equity and rights of local producers and smallholders in their access to markets are recognized, and potential perverse social outcomes are continuously evaluated as part of the target validation process.

Therefore, companies should include a preliminary assessment of the potential consequences of their actions to be implemented in landscape initiatives in their target documentation, to identify any potential for negative or unintended impacts on people and the environment. Engagement within a multi-stakeholder process can expose companies to stakeholders that may more clearly see such risks and is a clear benefit of broad stakeholder engagement within a landscape context as part of a landscape initiative. Here companies can be more aware of potential trade-offs and consider whether these trade-offs are acceptable or not within the context of the landscape initiative and land targets.

In the latter case, steps need to be taken to avoid or mitigate these unacceptable outcomes. The company should then be able to better communicate about any trade-offs and the steps taken to avoid or mitigate any unacceptable outcomes (see also ISEAL, 2023).<sup>59</sup>.

.

<sup>58</sup> Respecting Rights of Indigenous Peoples and Local Communities in Landscape Initiatives: A Guide for Practitioners on Minimum Safeguards and Evolving Best Practices. 2023.

https://www.proforest.net/fileadmin/uploads/proforest/IPLCs in Landscape Initiatives.pdf

https://www.isealalliance.org/get-involved/resources/joint-landscape-position-papers-20222023

#### 3.2. How to set a Landscape Engagement target

All companies required to set a Landscape Engagement target (see section i, "How to determine if your company must set Land targets") must follow this summarized procedure to identify target requirements and prepare all required materials to be submitted for target validation.

#### 1. Selection of landscapes for engagement

- a. **Use one of two approaches** (outlined in more detail in section 3.2.1 below) for prioritization of landscapes:
  - Approach 1: Choosing landscapes for engagement in connection with SBTN Steps 1 & 2 and in connection with Land Footprint Reduction target.
  - Approach 2: Choosing landscapes for engagement in connection with No Conversion of Natural Ecosystems target.
- b. Evaluate existing candidate prioritized landscape initiatives against the Maturity Matrix and minimum criteria for landscape investments and actions.
- c. Calculate % coverage of land-use impact of selected initiatives.
- d. If, while selecting landscapes for engagement, companies are not able to find an existing landscape initiative in prioritized landscapes, they can set up new initiatives following the key minimum criteria to be validated in the target validation process.

#### 2. Calculate baseline information of selected landscapes

Using a subset from the list of metrics from section 3.3.1, "List of potential metrics", calculate the required baseline information of selected landscapes.

#### 3. Commit to substantial improvement of ecological and social conditions in the landscape

This commitment must be in line with the selected landscape initiative objectives and material land impacts. Companies *commit to* substantially increase ecological and social conditions at the landscape level for the selected landscapes using recommended metrics and stakeholder-defined landscape initiative objectives.

#### 4. Develop an action plan for engagement in the landscape

- a. Companies commit to develop and/or contribute to collective actions within landscape initiatives.
- b. Companies assess the potential negative social or environmental impacts from their potential engagement in the landscape.
- c. Companies should choose appropriately aligned indicators to measure and track progress in their landscape initiatives.

#### 5. Target validation

A company is ready to submit its data for target validation (see section 3.3, "Target validation and disclosure"). Once the target is approved, a company can make a public statement as outlined in the SBTN claims guidance.

#### 3.2.1. Selection of material landscapes – two approaches

Two main approaches are outlined below. They provide guidance on how a company will prioritize landscapes for engagement:

Table 13: Two approaches for selecting material landscapes

#### Approach 1

Choosing landscapes for engagement in connection with SBTN Steps 1 & 2 and in connection with Land Footprint Reduction target.

#### Approach 2

Choosing landscapes for engagement in connection with No Conversion of Natural Ecosystems target

This approach is for companies who have low levels of conversion in their operations or supply chains and for those who have to set a Land Footprint Reduction target. This approach links back to analysis carried out in Steps 1 & 2 of the SBTN methodology.

This approach is suitable for companies with **significant amounts of conversion** within their operations or supply chain.

#### Approach 1. Choose landscapes for engagement in connection with SBTN Steps 1 & 2

For companies who have low levels of conversion in their operations or supply chains, landscape engagement should be prioritized using Steps 1 & 2 of SBTN's guidance. This approach must be followed also by companies that are required to set a Land Footprint Reduction target.

After using the SBTN methods for Step 1: Assess and Step 2: Interpret & Prioritize, companies will have already estimated their value chain pressures and know where these are occurring.

Using the pressure estimates generated for those sector activities or high-impact commodities for Land Use (km²) and the associated states in Step 1b: Value chain assessment, companies can choose the landscapes within which to set Landscape Engagement targets in several ways.

- 1. **For companies who are only setting SBTN Land targets**, it is recommended that they use a combination of Impact of Land Use area and State of Nature assessment approach to determine the top-ranked landscapes for which to set Landscape Engagement targets.
  - a. Using the outputs of Step 1b and Step 2, rank landscapes using:
    - i. Land Use area (km²) and
    - ii. any combination of terrestrial ecosystem State of Nature (pressure-sensitive and biodiversity) metrics (e.g., % tree cover, Species Threat Abatement and Restoration (STAR) metric, etc.) to rank landscapes for potential engagement.
  - b. Choose a % land area coverage based on the Land Use area for the company supply chain as appropriate to the company supply chain position.
    - i. We recommend at least 10% coverage out of the Land Use area of the supply chain of a company for a validated target.
    - The number may be higher for production-side companies and lower for demand-side companies.
    - iii. In the validation form, companies should disclose the approach to landscape selection and % coverage including a justification statement for each.
    - iv. As noted in target validation requirements, when the percentage of coverage is 10% or more of the total Land Use area, then the requirement on coverage is satisfied. Otherwise, a company must engage in an additional landscape initiative, for a total of two, and will satisfy the requirement regardless of the coverage.
- 2. For companies who are setting multiple targets across water, land, and climate, we recommend an Impact on Multiple Pressures with State of Nature assessment.
  - a. Companies should follow the same approach as outlined above, but also **add priority water basins or climate impact landscapes to the analysis**.
  - b. Companies will need to concentrate resources across multiple areas of activity—this approach allows them to get to scale.
  - c. Companies should still be transparent about the % coverage and rationale of their Land Use estimates and State of Nature assessment; however, we recognize that the coverage may be lower if choosing to focus on places that provide multiple outcomes.

**Note:** Land Footprint Reduction target does not mandate that the lands taken out of production are restored to natural lands since these methods cannot hope to capture the tenure and rights contexts of all such lands and due to data constraints. That said, restoring lands taken out of production to nature is a worthy goal in many contexts, including as a contribution to a Landscape Engagement target. In addition, a Landscape Engagement target can help companies and other stakeholders link goals to sustainably boost productivity with goals to protect and/or restore natural ecosystems in critical landscapes.

Companies who set a Land Footprint Reduction target <u>must</u> use the Landscape Engagement target to align lands removed from production with local or regional landscape initiatives, as well as the biodiversity (CBD), climate (UNFCCC), and land degradation (UNCCD) agendas over time.

Companies should report on the % of their land footprint that each landscape initiative is estimated to cover in their validation submission and track and disclose changes in land footprint related to those landscape initiative(s) over time.

For companies who have a low land footprint or already have advanced significant sustainability improvements on their sourcing lands (e.g., 100% Forest Stewardship Council certification on fiber sourced), it may be more appropriate for them to prioritize landscapes using the State of Nature assessment.

To comply with this approach, companies should complete the assessment in Steps 1b and 2, and document for each landscape the improved land management practice or landscape investments already completed in that landscape. Then use the State of Nature criteria to select landscapes for engagement and document rationale. Please note that this approach will be accepted for the next 1-2 years of SBTN Land targets.

Once Version 2.0 is launched with the thresholds and translational science to link outcomes to corporate actions, a company may need to come back and assess whether the sustainable management activities it has implemented on its sourcing lands are, in fact, enough. This could result in a re-calibration of activities on sourcing lands to align them with the necessary global biodiversity and nature outcomes.

#### Approach 2. Choose landscapes for engagement in connection with a No Conversion of Natural Ecosystems target

The No Conversion of Natural Ecosystems target requires companies to commit to achieving no-conversion across their operations and supply chain volumes and to make and disclose progress toward that goal. Following this approach companies will select landscapes based on the assessment of conversion that occurred between the cutoff date and the date their No Conversion Target is set. These should be landscapes that exhibit the highest levels of ecosystem conversion.

Landscape initiatives and collaboration between multiple stakeholder groups can help companies in their efforts to achieve Target 1: No Conversion of Natural Ecosystems.

Additionally, collective action in landscape initiatives, such as between producers of conversion-driving commodities, sourcing companies, and local communities and administrations can support the remediation of land that was converted post cut-off date.

Please see section 3.2.5 for further elaboration on how landscape initiatives can support the achievement of Target 1 on No Conversion of Natural Ecosystems.

#### 3.2.2. Screening of landscape readiness - Maturity Matrix

The Maturity Matrix (see Table 14), produced by CDP in collaboration with SBTN Land Hub, ISEAL, Proforest, and Tropical Forest Alliance, is built on the core principles of landscape and jurisdictional initiatives 60 and the key characteristics of effective corporate engagement.

The key criteria outlined in the Matrix guide companies setting a Landscape Engagement target in assessing and prioritizing landscape initiatives in which companies will engage.

More broadly, the Matrix can guide company investment and action in landscape initiatives and stimulate the adoption of transparent reporting systems through which a company can demonstrate its contribution to the actions and processes that form the core of the initiative.

The key criteria are based on:

The scale of the initiative

- The involvement of multi-stakeholder groups in the process 2.
- The identification of collective goals and action and investments to be deployed collectively to achieve the 3.
- The presence of a transparent reporting or information system.

Figure 8 summarizes the criteria in a nested way, recognizing that the scale of an approach is a prerequisite to other elements of a mature, effective landscape initiative.

<sup>60</sup> Sayer, J., T. Sunderland, J. Ghazoul, J.-L. Pfund, D. Sheil, E. Meijaard, M. Venter, A. K. Boedhihartono, M. Day, C. Garcia, C. van Oosten, and L. E. Buck. 2013. Ten principles for a landscape approach to reconciling agriculture, conservation, and other competing land uses. Proceedings of the National Academy of Sciences 110:8349-8356.

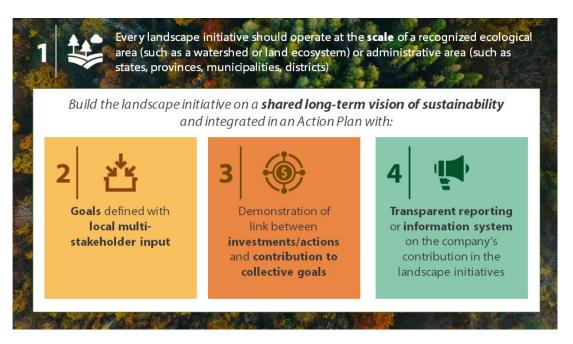


Figure 8: Summary of key criteria of landscape initiatives - adapted from CDP

Three broad levels of maturity have been defined, considering the four criteria outlined above with more detailed descriptions of each in Table 14:

#### Comprehensive

- The landscape or jurisdictional initiative is robust enough or at a stage of maturity to deliver lasting sustainability outcomes based on the collective goals in the landscape or jurisdiction in question.
- Companies engaging in "comprehensive" landscape and jurisdictional initiatives should demonstrate that the initiatives have adequate conditions for the maintenance/permanence of those elements secured in time.

#### **Partial**

- The landscape or jurisdictional initiative is in an early/mid stage of development and demonstrates that it is progressing steadily toward maturity.
- These initiatives should comply with the first criteria of scale and companies should demonstrate that
  actions/investments are supporting the progress and maturity toward complying with the three
  additional criteria.

#### Uncertain

- The landscape or jurisdictional initiative is not considered qualifying or mature.
- Initiatives not considered qualifying either do not operate at the scale of a recognized geographic, administrative, or ecological boundary, or do not demonstrate evidence of addressing or planning to address the additional three criteria. In these cases, companies are encouraged to set/support the creation of a landscape initiative that considers the overarching key criteria.

Table 14: Landscape and jurisdictional maturity matrix

Criteria	Operation at the scale of a landscape or jurisdiction	Multi-stakeholder process/platform	Collective goals and actions	Transparent reporting or information system
Comprehensive	Scale of initiative corresponds to a recognized geographic, administrative, or ecological boundary.  E.g., the initiative works in a subnational jurisdiction partnership between three municipalities that support the management of a watershed.	(civil and government) are organized and involved in the design, implementation, and monitoring. Gender, age and local and Indigenous community representativity is ensured and effectively included.  E.g., NGOs, local and Indigenous communities, local governments, private sector regularly meet to	Stakeholders have defined collective goals related to human well-being, sustainable production (e.g., of high-impact commodities), and landscape conservation. Collective actions and investments are making progress against the defined goals.  E.g., the landscape stakeholders have agreed on their collective goals and actions for sustainable development, using collaborative workshops for goal-and target-setting in early project stages.	at the landscape scale is tracked by several involved stakeholders and
Partial	Scale of initiative corresponds to a recognized geographic, administrative, or ecological boundary.  E.g., the initiative works in a subnational jurisdiction partnership between three municipalities that support the management of a watershed.	involved.  E.g., the company collaborates with an NGO that is supporting the landscape partnership, with no	Actions go beyond internal company objectives and are determined by some stakeholders, or are planned to be developed collaboratively.  E.g., a company supports the initiative to improve its traceability and certification strategy, while also having a designated conservation area.	
Uncertain	Area of initiative is limited to specific sourcing plots/plantations of company interest, covers several geographically distinct and separate boundaries, or does not describe any boundary.	involved in the initiative. No additional stakeholder groups	Only internal company objectives are included, or holistic goals have not yet been determined.  E.g., selected goals and qualitative responses only address production/productivity goals.	

#### 3.2.3. Criteria for validated landscape initiatives

The key criteria of landscape initiatives presented in the previous section inform the minimum requirements that the landscape initiative selected for engagement and presented for target validation must fulfil.

The minimum requirements of landscape initiatives for target validation are:

- Every landscape or jurisdictional approach <u>must</u> operate at the scale of a recognized ecological area (such as watershed or land ecosystem) or administrative area (such as states, provinces, municipalities, districts).
- The visions and needs of relevant stakeholder groups <u>must</u> be included in the design, implementation, and monitoring of an initiative.
- 3. There are collective goals and actions for nature and people.
- 4. There are transparent reporting and presentation/information systems sharing the actions/investments made in the initiative.

Please note that while these minimum requirements are necessary for the validation of the one or two landscape initiatives selected for setting a Landscape Engagement target, SBTN <u>recommends</u> companies to:

- engage in initiatives that are not yet mature and follow the guidelines provided in this chapter and in <u>supplementary material</u> for improving the maturity of the initiatives; and
- establish new landscape initiatives beyond target requirements, as multi-stakeholder, collective action will be crucial in achieving science-based targets for nature at scale.

#### 3.2.4. Establishing and improving landscape initiatives

In situations where the landscape initiatives prioritized do not meet the criteria for validation or when landscape initiatives are not present in the prioritized locations, companies can either present an action plan and work toward changing the initiatives for compliance against the Maturity Matrix, or they can develop new landscape initiatives by following a list of mandatory criteria and working toward an improvement plan along the Maturity Matrix.

Considering ISEAL's position papers.<sup>61</sup> and CDP's Maturity Matrix, a new landscape initiative needs to be set up following these principles:

#### 1. Operation at the scale of a landscape or jurisdiction

 Every landscape or jurisdictional approach should operate at the scale of a recognized ecological area (such as watershed or land ecosystem) or administrative area (such as states, provinces, municipalities, districts).

#### 2. Goals are defined with local multi-stakeholder input

Companies should focus their investments and actions on the sustainability issues and goals that are most relevant in the respective landscape. Companies should not define in isolation which issues and goals are most relevant but be informed by input from an inclusive and representative cross-section of stakeholders in the landscape, including, where present, Indigenous Peoples and local communities.

#### 3. Demonstration of contribution to collective goals and actions

- Companies should be able to set up the new initiative in a way that they can demonstrate a reasonable and substantial link between their investments or actions and one or more of the agreed landscape goals.
- An effective landscape or jurisdictional initiative should determine and act on multiple goals shared among relevant stakeholders, addressing sustainable production (such as commodities), human well-being, and landscape conservation.

#### 4. Transparent reporting or information system

- o It is expected that companies provide transparent reporting on their contribution in landscape initiatives or present an information system on the actions/investments made in the initiative. SBTN acknowledges that the monitoring of performance in landscape initiatives is more often implemented by the initiatives and their implementing partners.
- According to CDP disclosure insights, this criterion is usually the least developed on corporate engagements in landscape initiatives due to the level of coordination it requires with all of the above criteria.
- An indicator of progress on this criterion includes using specific landscape-level assessment tools such as LandScale, Source-up, and the activity framework of the Forest Positive Coalition, among others.

In general, companies should seek to improve conditions in the landscape as a whole, rather than work only for a specific set of producers or enterprises. Landscape investments and actions should complement supply chain investments by creating a more resilient environment and better conditions for the long-term well-being of local communities.

To make sure landscape initiatives achieve their objectives, companies can initiate or contribute to a varied range of activities and actions in collaboration and alignment with a landscape initiative. Companies' actions can range from avoidance and reduction of pressures on nature loss, to restoration and regeneration of the state of nature

.

 $<sup>^{61}\,</sup>https://www.isealalliance.org/get-involved/resources/joint-landscape-position-papers-20222023$ 

(e.g., the extent and integrity of ecosystems and species extinction risk), and the transformation of underlying socio-economic systems at multiple levels to address the drivers of degradation and nature loss. All of these approaches will be instrumental in successfully achieving landscape scale objectives.

#### 3.2.5. Relationship with other land, climate and freshwater targets

All of the SBTN Land targets are designed to work together to incentivize the action and engagement that companies will implement to contribute to regional and global nature goals. These actions span all categories of the SBTN AR³T Framework. Companies that engage in material landscapes will avoid the conversion of natural ecosystems in line with the first land target and Approach 2. Large agricultural companies that are required to set a Land Footprint Reduction target will link the land taken out of production with the broader landscape goals as defined by landscape initiatives in which they engage. Companies that are required to set all three of the Land targets should be able to demonstrate how these targets work together within a landscape scale, even if additional actions on No Conversion of Natural Ecosystems and Land Footprint Reduction take place across their entire value chains.

#### Landscape Engagement and Target 1: No Conversion of Natural Ecosystems

Engaging in landscape initiatives through collective actions will help companies in their efforts to achieve Target 1: No Conversion of Natural Ecosystems.

Landscape engagement is widely considered to be a key success factor for tackling deforestation and conversion of natural ecosystems. <sup>62</sup> <sup>63</sup> by addressing local drivers of conversion, driving collective action, ensuring that efforts to halt the conversion of natural ecosystems also deliver outcomes for local communities, and reducing the risk of leakage, for example by:

- Bringing together companies from different sectors
- Expanding action beyond the scale of individual operational sites
- Building partnerships with local communities and with local administration
- Considering local needs
- Protecting livelihoods and human rights
- Planning collectively for land-use
- Providing choices that protect remaining natural ecosystems
- Remediating conversion since cut-off date

#### Landscape Engagement and Target 2: Land Footprint Reduction

Companies that set a Land Footprint Reduction target must appropriately balance the need to use land more efficiently with avoiding unsustainable forms of agricultural intensification (e.g., overuse of fertilizers and chemical inputs) that would reduce the ecological integrity of the landscape and would therefore conflict with outcomes of the Landscape Engagement target.

Landscape engagement offers a framework in which the land freed up to achieve a Land Footprint Reduction target is used for achieving broader nature and climate goals. For instance, it may be possible to restore land removed from agricultural production, which can have positive impacts on ecological integrity, biodiversity, soil quality, and freshwater quality, and can increase carbon sequestration.

It follows, that in the context of landscape engagement, a company's efforts to reduce its land footprint and/or increase agricultural productivity can support the achievement of other environmental goals for which it can gain recognition. For instance, where data are available and where there is a clear link to a landscape-level initiative, companies can report how many hectares are liberated for nature, for the establishment of ecological corridors, the increase of ecosystem connectivity, the support of human rights to cultural heritage, the restoration or historical tenure, in support of human health, or many other possibilities. The company can also show how its actions are contributing to food security while simultaneously contributing to ecosystem protection and restoration in important landscapes.

#### Landscape Engagement and climate targets

The Land targets can support the achievement of climate targets (see Annex 3 for a preliminary overview of action that can positively contribute to the achievement of multiple targets) and limit trade-offs and unintended consequences that could emerge from the implementation of climate action without the consideration of impacts that this may have on nature. The integration of climate and nature at the target-setting level incentivizes approaches that can assess trade-offs and find optimal solutions to corporate investments in nature and climate targets. For example, a climate-only lens might lead to fast-growing, monoculture, non-native tree planting for rapid carbon sequestration where land is relatively cheap (i.e., the biodiversity-rich tropical belt). This may have disastrous impacts on water availability, biodiversity loss, and resilience.

The Landscape Engagement target can ensure that activities such as restoration are linked with what nature and people need in a specific landscape.

#### Relationship with Freshwater targets

64

 $<sup>^{62}</sup>$  https://www.theconsumergoodsforum.com/news\_updates/landscape-engagement-is-key-to-tackling-deforestation-says-cgf-sustainability-director/

 $<sup>^{63}\,</sup>http://forest solutions.panda.org/solutions/landscape-approaches$ 

The Landscape Engagement target can also form an integral part of the target-setting process of the SBTN Freshwater targets. If a company is planning to set a Landscape Engagement target in the same basin where it is using a local model to set Freshwater Quantity/Quality targets, then it should first follow the necessary steps for setting a Freshwater target, by following sections 3.1.2 and 3.1.3 of the SBTN Freshwater Guidance. When using a local model for Freshwater targets, in fact, a company is setting freshwater targets that are based on hydrological and/or freshwater quality models specific to a given basin (i.e., developed for that basin). These are paired with locally based thresholds, emphasizing those which are recognized by the local basin management authority or water resources management agency. Stakeholder engagement is a critical part of ensuring that the model and threshold chosen are appropriate and compatible with corporate data, and it therefore strongly aligns with and complements several requirements of the Landscape Engagement target in this guidance.

Companies should make sure they provide the necessary Freshwater documentation as part of their validation submission, before continuing with the Landscape Engagement target.

#### 3.3. Target validation and disclosure

To begin the target validation process, companies <u>must</u> submit to SBTN:

- 1. ISIC sector classification(s) describing their direct operations and upstream activities.
- 2. Data required in section ii, "Data requirements to set Land targets".
- 3. Demonstrated engagement with one landscape initiative that covers 10% of land use impact (as defined in Step 2) OR demonstrated engagement in two landscape initiatives.
- 4. Descriptive rationale of the process chosen for the selection of priority landscapes.
- 5. Results of the screening of readiness status of landscape initiatives selected using the Maturity Matrix (see section 3.2.2). Landscape initiatives must satisfy the following minimum requirements:
  - i. Operate at the scale of a recognized ecological area (such as watershed or land ecosystem) or administrative area (such as states, provinces, municipalities, districts).
  - ii. Include the needs of relevant stakeholder groups in the design, implementation, and monitoring of an initiative.
  - iii. Have clear collective goals that go beyond a company's objectives and are determined through a multi-stakeholder process.
  - iv. Have transparent reporting and presentation/information systems sharing the actions/investments made in the initiative.
- 6. Demonstrated engagement within an iterative process of stakeholder consultation that includes relevant parties as needed.
- 7. Evidence that an adequate and impartial assessment of needs of local communities has taken place within this stakeholder consultation.
- 8. Alignment of corporate actions with community needs and objectives resulting from the stakeholder consultation process.
- 9. Measurement of the baseline status of landscape ecological and social conditions.

#### 3.3.1. List of potential metrics - baselining for ecological and social conditions

SBTN acknowledges the variety of indicators, metrics and indexes that can be used to assess ecological and social conditions in landscapes. While further scientific development and ground testing are needed to identify a specific set of indicators to inform the next version of Land targets based on spatially explicit thresholds, companies setting a Landscape Engagement target will assess the use of an appropriate set of metrics to be selected according to the needs of specific locations and in collaboration with other stakeholder groups involved in the initiative. Companies should therefore be able to define and select local metrics to report on key issues for the local context.

Below in Table 15 a non-exhaustive list of potential metrics is presented.

The list has been compiled based on availability and usability, and it is the outcome of a selection from SBTN methods and several commonly used landscape assessment frameworks, such as LandScale Assessment Framework <sup>64</sup>, Restoration Opportunities Assessment Methodology (ROAM). <sup>65</sup>, and Landscape Reporting Framework from GCF. <sup>66</sup>. The list also includes metrics from the CBD's Global Biodiversity Framework monitoring guidance.

 $^{65}\,https://www.wri.org/research/restoration-opportunities-assessment-methodology-roam$ 

<sup>64</sup> https://www.landscale.org/assessment-framework/

 $<sup>{\</sup>it 66} https://www.proforest.net/fileadmin/uploads/proforest/Documents/Landscape\_Action\_Progress\_Reporting\_Framework\_2022.pdf$ 

Table 15: List of potential metrics for ecological and social conditions  $\,$ 

Indicator	Topic	Metric
1.1	Ecosystems	Proportion of target boundary A land area under productive and sustainable land management.
1.2	Ecosystems	Total area (ha) within the engaged landscape (s) of natural lands converted since 2020 (SBTN Natural Lands Map).
1.3	Ecosystems	Total area (ha) of land classified as Core Natural Lands for the No Conversion of Natural Ecosystems target.
1.4	Ecosystems	Total area (ha) "under restoration" in the landscape.
1.5	Ecosystems	Coverage (in % out of total area in the landscape) of protected areas and other effective conservation measures (OECMs).
1.6	Ecosystems	Total area (ha) and percentage (%) of natural ecosystems in the landscape that are currently degraded
1.7	Ecosystems	Biodiversity risk assessment including dependencies and impacts using WWF's Biodiversity Risk Filter.
1.8	Ecosystems	Water risk assessment using the WWF Water Risk Filter or WRI Aqueduct.
1.9	Ecosystems	Species Threat Abatement and Restoration (STAR) score at the landscape scale (using freely available 5 km2 resolution data).
1.10	Ecosystems	Species Threat Abatement and Restoration (STAR) score at the landscape scale (using finer resolution data through data purchased through an Integrated Biodiversity Assessment Tool subscription).
1.11	Ecosystems	Services provided by ecosystems or an assessment of critical natural assets.
1.12	Ecosystems	Total climate regulation services provided by ecosystems by ecosystem type (System of Environmental Economic Accounts).
1.13	Ecosystems	Carbon stocks and annual net GHG emissions, by land-use category, split by natural and non-natural land cover.
2.1	Governance	Number of stakeholder groups involved, (i.e.: Representatives of local communities; Representatives of producers; Representatives of government; Representatives of Indigenous Peoples (if applicable); others.)
2.2	Governance	Type of governance implemented in the landscape initiative does - full, equitable, inclusive, effective, and gender-responsive representation and participation in decision-making, including a gender-action plan.
2.3	Governance	Number of unresolved land and resource conflicts or grievances. <sup>67</sup> , and the area of land (ha) subject to such conflicts
2.4	Governance	User-defined metric(s) on access & use rights for key natural resources in the landscape
2.5	Governance	Number of stakeholder organizations with full, equitable, inclusive, effective, and gender-responsive representation and participation in decision-making, including a gender-action plan.
2.6	Governance	Proportion of total adult population with secure tenure rights to land, (a) with legally recognized documentation, and (b) who perceive their rights to land as secure, by gender and type of tenure.
3.1	Health and Wellbeing	Percentage (%) of female and male population living below the local poverty line (or, if this is not specified, earning <\$1.90/day)
3.2	Health and Wellbeing	Percentage (%) of girls and boys that are undernourished
3.3	Health and Wellbeing	Percentage (%) of households without electricity
3.4	Health and Wellbeing	Number of farmers realizing additional benefits and income streams
3.5	Health and Wellbeing	Percentage (%) of households without access to safe drinking water within a 15-minute walk from home

-

 $<sup>^{67}</sup>$  For good practice of grievance mechanism, please also see: https://www.isealalliance.org/get-involved/resources/grievance-mechanisms-briefing-note-twentyfifty-bonsucro-rjc

In addition to the potential metrics listed above, companies may also consider the use of composite indexes to measure the ecological condition in landscapes, such as the Ecosystem Integrity Index (EII) and SEED Biocomplexity Index, among others.

 $\,$  EII is being developed by UNEP-WCMC. $^{68}$  and provides an index of the structure, composition, and function of ecosystems within a defined boundary. $^{69}$ 

SEED is a multi-composite index that monitors and measures biodiversity at scale and it attempts to put together the variation that exists within species (genetic diversity), between species (species diversity) and across ecosystems (ecosystem diversity). Both indexes are currently under development and further guidance will be given in future versions of the guidance.

#### 3.4. Template statement for Landscape Engagement targets

Landscape Engagement targets will be stated in the following form:

Box 10: Formulation of No Conversion of Landscape Engagement target. "substantial improvement" will be explored during the pilot phase

[Company name] is engaged in [initiative name] and committed to a substantial improvement in ecological and social conditions by 2030.

<sup>68</sup> https://www.biorxiv.org/content/10.1101/2022.08.21.504707v1.full

<sup>&</sup>lt;sup>69</sup> Please see the supplementary material for more information about the use of the EII in landscapes.

### **ANNEXES**

#### **ANNEX 1: No Conversion of Natural Ecosystems**

#### Conversion-driving commodities list

Table 16: Global land conversion-driving commodities that are relevant across biomes

Soft commodities	Source
Cassava	Phalan, 2013 <sup>70</sup> ; Jayathilake, 2021 <sup>71</sup> Pendrill, 2022 <sup>72</sup>
Cattle pasture (beef/ dairy/ leather)	Multiple sources
Cocoa	Multiple sources
Coffee	Hoang, 2021 <sup>73</sup>
Maize	Multiple sources
Oil Palm	Multiple sources
Rice	Multiple sources
Rubber	Multiple sources
Sorghum	Phalan, 2013. <sup>74</sup>
Soybeans	Multiple sources
Sugarcane	Phalan, 2013 <sup>.75</sup> ; Dryad, 2020. <sup>76</sup>
Timber/wood fiber	Multiple sources
Wheat	Multiple sources

Activities/applications	Source
Biofuels (ethanol, solid biomass, etc.)	Multiple sources
Feed for animal protein—cattle, pork, chicken, aquaculture, etc.	Multiple sources

<sup>70</sup> Phalan B, Bertzky M, Butchart SHM, Donald PF, Scharlemann JPW, et al. (2013) Crop Expansion and Conservation Priorities in Tropical Countries. PLoS ONE 8(1): e51759. doi:10.1371/journal.pone.0051759

<sup>7</sup> Jayathilake, H. Manjari, et al. 'Drivers of deforestation and degradation for 28 tropical conservation landscapes,' Royal Swedish Academy of Science.

Ambio 2021, 50:215-228.

<sup>72</sup> Pendrill, F., T. A. Gardner, P. Meyfroidt, U. M. Persson, J. Adams, T. Azevedo, M. G. Bastos Lima, M. Baumann, P. G. Curtis, V. De Sy, R. Garrett, J. Godar, Pendrill, F., T. A. Gardner, P. Meyfroidt, U. M. Persson, J. Adams, T. Azevedo, M. G. Bastos Lima, M. Baumann, P. G. Curtis, V. De Sy, R. Garrett, J. Godar, E. D. Goldman, M. C. Hansen, R. Heilmayr, M. Herold, T. Kuemmerle, M. J. Lathuillière, V. Ribeiro, A. Tyukavina, M. J. Weisse, and C. West. 2022. Disentangling the numbers behind agriculture-driven tropical deforestation. Science 377:eabm9267.

Biguyen Tien and Kanemoto, Keiichiro. 'Mapping the deforestation footprint of nations reveals growing threat to tropical forests,' Nature Ecology & Evolution, VOL 5, June 2021, 845–853.

Phalan B, Bertzky M, Butchart SHM, Donald PF, Scharlemann JPW, et al. (2013) Crop Expansion and Conservation Priorities in Tropical Countries. PLoS ONE 8(1): e51750. doi:10.1371/journal.pone.0051750

ONE 8(1): e51759. doi:10.1371/journal.pone.0051759

76 Quantis, Dryad model for deforestation based on FAO production and crop expansion data. Accessed 2020 as part of project for WWF contract identifying the deforestation driving commodities for Project Gigaton.

Table 17: Regional land conversion-driving commodities that are relevant to a particular region or biome

Soft commodities	Source
Avocados	Dryad, 2020. <sup>77</sup>
Banana	Meyfroidt, 2014. <sup>78</sup> ; Jayathilake, 2021. <sup>79</sup>
Beans	Phalan, 2013. <sup>80</sup>
Buckwheat	Plowprint, 2022. <sup>81</sup>
Camelina	Plowprint, 2022. <sup>82</sup>
Canola	Plowprint, 2022. <sup>83</sup>
Charcoal, commercial	Jayathilake, 2021. <sup>84</sup>
Coconut	Dryad, 2020.85; Jayathilake, 2021.86
Cotton	Dryad, 2020. <sup>87</sup>
Cowpeas	Phalan, 2013 <sup>88</sup>
Grapes	Plowprint, 2022. <sup>89</sup>
Groundnut	Phalan, 2013 <sup>90</sup>
Millet	Phalan, 2013 <sup>.91</sup>
Mustard	Plowprint, 2022 <sup>92</sup>
Onions	Plowprint, 2022. <sup>93</sup>

<sup>77</sup> Quantis, Dryad model for deforestation based on FAO production and crop expansion data. Accessed 2020 as part of project for WWF contract identifying the deforestation driving commodities for Project Gigaton.

<sup>78</sup> Meyfroidt, Patrick, et al. 'Multiple pathways of commodity crop expansion in tropical forest landscapes,' Environmental Research Letter, 9 (2014) 074012 (13pp).

79 Jayathilake, H. Manjari, et al. 'Drivers of deforestation and degradation for 28 tropical conservation landscapes,' Royal Swedish Academy of Science.

<sup>\*\*</sup>Spatiment, it in Hamilton, it is a state of detectable and a large of the Ambio 2021, 50:215-228.

\*\*O Phalan B, Bertzky M, Butchart SHM, Donald PF, Scharlemann JPW, et al. (2013) Crop Expansion and Conservation Priorities in Tropical Countries. PLoS ONE 8(1): e51759. doi:10.1371/journal.pone.0051759

<sup>81</sup> WWF, 2022 PlowPrint Report, 2022

<sup>82</sup> WWF, 2022 PlowPrint Report, 2022 83 WWF, 2022 PlowPrint Report, 2022

<sup>84</sup> Jayathilake, H. Manjari, et al. 'Orivers of deforestation and degradation for 28 tropical conservation landscapes,' Royal Swedish Academy of Science. Ambio 2021, 50:215-228.

Sound and a degradation and degradation of the contract identifying and model for deforestation based on FAO production and crop expansion data. Accessed 2020 as part of project for WWF contract identifying

ченныя, длужи иниет ил исплемения извеч он PAO production and crop expansion data. Accessed 2020 as part of project for WWF contract identifying the deforestation driving commodities for Project Gigaton.

8 Jayathilake, H. Manjari, et al. 'Drivers of deforestation and degradation for 28 tropical conservation landscapes,' Royal Swedish Academy of Science. Ambio 2021, 50:215-228.

<sup>87</sup> Quantis, Dryad model for deforestation based on FAO production and crop expansion data. Accessed 2020 as part of project for WWF contract identifying

the deforestation driving commodities for Project Gigaton.

\*\* Phalan B, Bertzky M, Butchart SHM, Donald PF, Scharlemann JPW, et al. (2013) Crop Expansion and Conservation Priorities in Tropical Countries. PLoS ONE 8(1): e51759. doi:10.1371/journal.pone.0051759

<sup>89</sup> WWF, 2022 PlowPrint Report, 2022

or Www, 2022 Prowrint Report, 2022
or Phalan B, Bertzky M, Butchart SHM, Donald PF, Scharlemann JPW, et al. (2013) Crop Expansion and Conservation Priorities in Tropical Countries. PLos ONE 8(1): e51759. doi:10.1371/journal.pone.0051759
or Phalan B, Bertzky M, Butchart SHM, Donald PF, Scharlemann JPW, et al. (2013) Crop Expansion and Conservation Priorities in Tropical Countries. PLos

ONE 8(1): e51759. doi:10.1371/journal.pone.0051759 92 WWF, 2022 PlowPrint Report, 2022

<sup>93</sup> WWF, 2022 PlowPrint Report, 2022

Pineapple	Meyfroidt, 2014. <sup>94</sup>
Potato	Plowprint, 2022. <sup>95</sup>
Radishes	Plowprint, 2022. <sup>96</sup>
Rye	Plowprint, 2022. <sup>97</sup>
Safflower	Plowprint, 2022. <sup>98</sup>
Speltz	Plowprint, 2022. <sup>99</sup>
Sugar beets	Plowprint, 2022.100; Dryad, 2020.101
Triticale	Plowprint, 2022_ <sup>102</sup>
Vetch	Plowprint, 2022. <sup>103</sup>

Hard commodities	Source
Bauxite	Luckeneder, 2021. 104
Coal, surface mining	Yu, 2018. 105
Copper	Luckeneder, 2021. <sup>106</sup>
Gold	Luckeneder, 2021. <sup>107</sup>
Iron	Luckeneder, 2021. <sup>108</sup>
Lead	Luckeneder, 2021. <sup>109</sup>
Manganese	Luckeneder, 2021. <sup>110</sup>
Nickel	Luckeneder, 2021. <sup>111</sup>
Palladium	SBTN HICL, 2022. <sup>112</sup>

94 Meyfroidt, Patrick, et al. 'Multiple pathways of commodity crop expansion in tropical forest landscapes,' Environmental Research Letter, 9 (2014) 074012 (13pp).

<sup>95</sup> WWF, 2022 PlowPrint Report, 2022

<sup>96</sup> WWF, 2022 PlowPrint Report, 2022 97 WWF, 2022 PlowPrint Report, 2022 98 WWF, 2022 PlowPrint Report, 2022

<sup>99</sup> WWF, 2022 PlowPrint Report, 2022 100 WWF, 2022 PlowPrint Report, 2022

<sup>101</sup> Quantis, Dryad model for deforestation based on FAO production and crop expansion data. Accessed 2020 as part of project for WWF contract identifying the deforestation driving commodities for Project Gigaton.

102 WWF, 2022 PlowPrint Report, 2022

WWF, 2022 PlowPrint Report, 2022
 WWF, 2022 PlowPrint Report, 2022
 Luckeneder, Sebastian, et al. 'Surge in global metal mining threatens vulnerable ecosystems,' Global Environmental change, 69 (2021) 102303.
 Yu, Le, et al. 'Monitoring surface mining belts using multiple remote sensing datasets: a global perspective,' Ore Geology Reviews, Volume 101, October 2018, Pages 675-687.

<sup>2018,</sup> Pages 675-687.

106 Luckeneder, Sebastian, et al. (Surge in global metal mining threatens vulnerable ecosystems, Global Environmental change, 69 (2021) 102303.

107 Luckeneder, Sebastian, et al. (Surge in global metal mining threatens vulnerable ecosystems, Global Environmental change, 69 (2021) 102303.

108 Luckeneder, Sebastian, et al. (Surge in global metal mining threatens vulnerable ecosystems, Global Environmental change, 69 (2021) 102303.

109 Luckeneder, Sebastian, et al. (Surge in global metal mining threatens vulnerable ecosystems, Global Environmental change, 69 (2021) 102303.

107 Luckeneder, Sebastian, et al. (Surge in global metal mining threatens vulnerable ecosystems, Global Environmental change, 69 (2021) 102303.

108 Luckeneder, Sebastian, et al. (Surge in global metal mining threatens vulnerable ecosystems, Global Environmental change, 69 (2021) 102303.

109 Luckeneder, Sebastian, et al. (Surge in global metal mining threatens vulnerable ecosystems, Global Environmental change, 69 (2021) 102303.

110 Luckeneder, Sebastian, et al. (Surge in global metal mining threatens vulnerable ecosystems, Global Environmental change, 69 (2021) 102303.

111 Luckeneder, Sebastian, et al. (Surge in global metal mining threatens vulnerable ecosystems, Global Environmental change, 69 (2021) 102303.

112 McCraine, Samantha, et al. (Surge in global metal mining threatens vulnerable ecosystems, Global Environmental change, 69 (2021) 102303.

SBTN HICL, 2022. <sup>113</sup>
Luckeneder, 2021. <sup>114</sup>
Luckeneder, 2021.115
Source
Jayathilake, 2021. <sup>116</sup>
WWF, Deforestation Fronts. 117
Jayathilake, 2021. <sup>118</sup>

#### References

- Henders, Sabine, et al, 'Trading forests: land-use change and carbon emissions embodied in production and exports of forest-risk commodities, 2015 Environ. Res. Lett. 10 125012.
- Hoang, Nguyen Tien and Kanemoto, Keiichiro. 'Mapping the deforestation footprint of nations reveals growing threat to tropical forests,' Nature Ecology & Evolution, VOL 5, June 2021, 845-853.
- Jayathilake, H. Manjari, et al. 'Drivers of deforestation and degradation for 28 tropical conservation landscapes,' Royal Swedish Academy of Science. Ambio 2021, 50:215-228.
- Luckeneder, Sebastian, et al. 'Surge in global metal mining threatens vulnerable ecosystems,' Global Environmental change, 69 (2021) 102303.
- McCraine, Samantha, et al. SBTN High Impact Commodity List, draft form 2022. Excel file shared via email.
- Meyfroidt, Patrick, et al. 'Multiple pathways of commodity crop expansion in tropical forest landscapes,' Environmental Research Letter, 9 (2014) 074012 (13pp).
- Pendrill, Florence, et al. 'Agricultural and forestry trade drives large share of tropical deforestation emissions,' Global Environmental Change, 56 (2019) 1-10.
- Phalan B, Bertzky M, Butchart SHM, Donald PF, Scharlemann JPW, et al. (2013) Crop Expansion and Conservation Priorities in Tropical Countries. PLoS ONE 8(1): e51759. doi:10.1371/journal.pone.0051759
- Quantis, Dryad model for deforestation based on FAO production and crop expansion data. Accessed 2020 as part of project for WWF contract identifying the deforestation driving commodities for Project Gigaton.
- WWF, 2022 PlowPrint Report, 2022.

WWF, Pacheco, P., Mo, K., Dudley, N., Shapiro, A., Aguilar-Amuchastegui, N., Ling, P.Y., Anderson, C. and Marx, A. 2021. Deforestation fronts: Drivers and responses in a changing world. WWF, Gland, Switzerland.

Yu, Le, et al. 'Monitoring surface mining belts using multiple remote sensing datasets: a global perspective,' Ore Geology Reviews, Volume 101, October 2018, Pages 675-687.

<sup>&</sup>lt;sup>113</sup> McCraine, Samantha, et al. SBTN High Impact Commodity List, draft form 2022. Excel file shared via email.

Luckeneder, Sebastian, et al. 'Surge in global metal mining threatens vulnerable ecosystems,' Global Environmental change, 69 (2021) 102303.

105 Luckeneder, Sebastian, et al. 'Surge in global metal mining threatens vulnerable ecosystems,' Global Environmental change, 69 (2021) 102303.

<sup>16</sup> Jayathilake, H. Manjari, et al. 'Drivers of deforestation and degradation for 28 tropical conservation landscapes,' Royal Swedish Academy of Science. Ambio 2021, 50:215-228.

<sup>118</sup> Jayathilake, H. Manjari, et al. 'Drivers of deforestation and degradation for 28 tropical conservation landscapes,' Royal Swedish Academy of Science.

Ambio 2021, 50:215-228.

#### b. First point of aggregation

The data requirements within the No Conversion of Natural Ecosystems target differ based on a company's value chain position(s) and proximity to the site of soft commodity harvest/production or hard commodity extraction (e.g., "the cradle" in life cycle assessment (LCA) terminology).

While "producers and site owners/operators" are clearly defined, as they own and/or operate the land where production/harvest and extraction occur, companies sourcing from producers and from "first point of aggregation" are less defined. These actors are key for spatially explicit target setting, as they should theoretically have traceability to the production or extraction site (where targets will be implemented). We understand that not all companies at the first point of aggregation have traceability for all supply chains at this time—the intention is for this to be a stretch goal for companies to implement over time. Increased transparency at the front end of supply chains will benefit companies further down the supply chain (closer to retail, consumers, and asset management) who can assess risk and take actions to align their supply chain with their stated goals.

Table 18 defines SBTN first point of aggregation for global conversion-driving commodities. For regional conversion-driving commodities, a consultation is currently ongoing. The proposed commodity-specific first point of aggregation will be tested during the upcoming piloting phase with the help of the companies within the initial target validation group that are piloting the land methods.

Table 18: STBN's suggestion for first point of aggregation

Global conversion-driving commodities	First Point of Aggregation  (The suggested point of aggregation will be tested and refined during the pilot phase with the support of piloting companies)
Cattle pasture (Beef/Dairy/Leather)	Meat Packing & Processing Facilities, Milk & Dairy Processing Facilities
Cocoa	Refineries and Grinders
Coffee	Processing (Drying to Grinding beans)
Maize	Wet & Dry Milling
Oil Palm	Palm oil mill and collection port
Rice	Rice Mill (Cleaning & Husking)
Rubber	Rubber Dealer/First Processing
Sorghum	Milling
Soybeans	Crushing Facilities
Sugarcane	Sugar mills
Timber/Wood Fiber	Timber Mill/Pulp Production Facility
Wheat	Milling Facilities
Biofuels (Ethanol, Solid Biomass, etc.)	Depending on feedstock, align with first point of aggregation above by commodity
Feed for Animal Protein – Cattle, Pork, Chicken, Aquaculture, etc.	Feed Mixing & Pellet Processing Facility

#### c. Accounting for land use change

### Accounting for land use change at the level of the production unit

Monitoring land use change (LUC) at the level of production units (e.g., farms, plantations, and forest management units) or project sites (e.g., mining sites, construction sites) provides the greatest amount of precision about the impact of company operations and supply chains and is the best way to determine whether products or sites are linked to recent deforestation or conversion. Accounting for LUC at this level requires known and mapped locations of the given production units, demarcated by georeferenced boundaries. The role of any given company in monitoring and accounting for LUC at the site level may differ depending on its position(s) in the supply chain. Upstream supply chain actors (i.e., producers, primary processors, and traders with visibility to the production unit) are in a position to monitor on-the-ground conditions. They should directly monitor and document LUC and furnish downstream buyers with information about LUC associated with the products being sold. Downstream companies that purchase commodities or derived products may assess recent deforestation and conversion at the site level by gathering data collected by their suppliers, monitoring known production sites directly using spatially explicit remote sensing data, or using third-party certification schemes with chain of custody models that provide traceability to origin.

Companies should apply the following steps to account for LUC and associated emissions at the scale of the production unit:

- 1. Identify the spatial boundaries of production units owned or managed by the company or known to produce materials in a company's supply chain.
- 2. Identify LUC events that have occurred within the spatial boundary since the cut-off date and during the emissions assessment period. Deforestation and conversion identified since the cut-off date should be reported through appropriate indicators. If there has been no deforestation or conversion on a production unit since the cut-off date, then product volumes from that production unit may be considered deforestation/conversion-free.

### Accounting for land use change at an area level

It is sometimes not possible or appropriate to assess conversion of natural ecosystems at the scale of specific production units in a company's supply chain. In these cases, both supply chain deforestation/conversion and scope 3 LUC emissions may be accounted for at the scale of a sourcing area in which production units are located.

Depending on the location, production context, and commodity, a sourcing area may be the supply-shed of a processing facility (such as a radius surrounding a palm oil mill), a production landscape (such as the area encompassing a smallholder cooperative), or a subnational jurisdiction.

Assessments at an area level serve as a proxy for direct LUC, and emissions accounting uses statistical LUC (sLUC) methods. By providing an estimate of LUC potentially allocated to a given product, sLUC inherently also considers some amount of indirect LUC—that is, pressure by expansion of one commodity that may lead to LUC for another commodity (see section 4.5 of AFi's guidance).

#### When land use change may be assessed at the level of a sourcing area

Accounting for deforestation and conversion associated with agricultural and forest commodities at the scale of a sourcing area may be appropriate in a range of circumstances, including when:

- Downstream companies do not have physical traceability to the production unit level and may therefore
  need to monitor LUC at the sourcing area level as the best available option. In this case, the sourcing area
  should be the smallest geographic area from which commodity volume is known to originate, and
  companies should also take steps to increase traceability of these volumes.
- A sourcing area is the most relevant scale for managing deforestation and conversion risk, for example where:
  - Upstream companies such as primary processors source commodity volumes from a specified radius or source-shed around their facilities without maintaining long-term buying relationships with specific producers.
  - o Companies source from smallholder producers whose materials are aggregated at the level of a co-op or collection point and where further traceability is not possible.
- Companies source from jurisdictions or landscapes where it can be shown that there has been no or negligible recent conversion. In these cases, companies may find it cost-effective to monitor deforestation/conversion at the level of such areas. Doing so requires regular monitoring to assess or confirm the risk status of these jurisdictions and identify any changes in risk status.

#### Methods to allocate land use change in a sourcing area to commodity volumes (AFi Guidance)

There are many approaches to allocating area-level data on LUC to commodity volumes sourced from that area, and improved data and methodologies are rapidly being developed. All such methods utilize remote sensing data repeated over the relevant time frames as well as statistics about agricultural production and land use in the area.

Land use change included in the allocation process: It is recommended that, when allocating LUC at an area level to specific commodity volumes, all LUC that may be related to agriculture (for crop or livestock products) or forestry (for forest products) is included in the analysis. Consideration of all agriculture—or forestry—related LUC allows

companies and others to best account for varied LUC trajectories or indirect LUC pressures, providing an appropriately conservative approach to allocation.

Time frame of land use change included in the allocation process: When accounting for LUC emissions, the 20-year or longer assessment period should be used to calculate LUC to be allocated. When accounting for deforestation and conversion, the cut-off date should be used to calculate the LUC to be allocated. When a sectoral or commitment cut-off date does not exist, a fixed reference date should be specified that is not later than 2020 and is recommended to be at least five years prior to the reporting year.

#### Allocation approaches

The GHGP provides two recommended approaches for allocating LUC in each area:

- 1. Allocation based on land occupation
- 2. Allocation based on commodity expansion.

Table 19 provides descriptions of these two approaches, and Chapters 7 and 17 of the draft Greenhouse Gas Protocol Land Sector and Removals Guidance provides additional detail on applying allocation methods to LUC emissions.

Table 19: Greenhouse Gas Protocol's approaches to allocation of land use change at the level of a sourcing area.

Basis for allocation	Method	Data needs specific to allocation approach	Data needs common to both allocation approaches
Relative land occupation  Called "shared responsibility approach" by GHG Protocol	Allocate recent land use change across products based on the relative land area occupied by each product	Total land area in agriculture and/or forestry in sourcing area  Amount of land area in production for commodity of interest in sourcing area	Area of LUC in sourcing area     Deforestation/conversion associated with agriculture and/or forestry since cutoff date     Associated LUC emissions for each year of
Relative product expansion Called "product expansion approach" by GHG Protocol	Allocate recent land use change across products based on the relative area of expansion for each product	Total area of expansion of agriculture and/or forestry production since cutoff date and in each year of the assessment period  Expansion of production area of commodity of interest since cutoff date and in each year of the assessment period	assessment period  Quantity of commodity of interest produced in the area  Quantity of commodity of interest sourced by the company from the area

Other allocation methods may be used if they meet the above criterion of considering all agricultural- or forestry-related LUC in the sourcing area. In particular, when commodities are a relatively small component of land use in an area, other more context-specific approaches may be warranted. Allocation approaches based on product-specific conversion—those which only consider LUC on land currently used for the production of a given commodity—may not effectively account for LUC trajectories in a sourcing area and therefore may not be credible. Such methods may be assessed through the piloting process of the GHGP Land Sector and Removals Guidance, and determination of whether this approach (called "spatially explicit sLUC approaches" by the GHGP) will be acceptable for LUC emissions accounting will be made following that period. In all cases, the method and data sources used to allocate LUC and associated emissions to products within a sourcing area should be clearly disclosed.

#### Steps for accounting for land use change at the level of a sourcing area

Companies should apply the following steps to account for LUC and associated emissions at the level of a sourcing area:

- Select an appropriate spatial boundary based on physical traceability of the product to a given area, for example a sourcing region or subnational jurisdiction.
- Use suitable data products to identify all areas within the spatial boundary where land use has changed from a forest or other natural ecosystem to agriculture or plantation forestry since the cut-off date (for deforestation/conversion accounting) and within the assessment period (for LUC emissions accounting).
- 3. Allocate deforestation and conversion **identified since the cut-off date to product volumes, using one of** the approaches identified in Table 19 or a similar credible method.
  - Deforestation/conversion footprint should be reported through appropriate indicators (see section 1.4), along with information on allocation methods and data sources.
  - If no LUC is identified within a given sourcing area, then volumes sourced from that area may be considered deforestation/conversion-free (see section 4.6 of AFi's guidance).

LUC emissions accounting and target setting (guided by the GHG Protocol and SBTi FLAG, respectively) requires companies to measure LUC and corresponding emissions based on a retrospective assessment period of 20 years or longer, starting from the reporting year and looking back in time.

If products have a crop cycle or rotation period greater than 20 years, then the assessment period should be at least as long as the crop rotation period. The length of the assessment period reflects the average time that it takes for soil carbon stocks to reach a new equilibrium following land use or conversion, and takes into consideration diverse LUC trajectories.

The GHG Protocol and SBTi FLAG guidance allows for flexibility in the approach used to allocate the total LUC emissions over the assessment period. Specifically, companies may choose to apply either linear discounting or equal discounting over time. See Chapter 7 of the Greenhouse Gas Protocol Land Sector and Removals Guidance for more detail.

The longer time frame included in LUC emissions for GHG accounting is based on how long emissions from ecosystem conversion remain in the global emissions budget. However, this calculation does not provide guidance on when that land conversion should stop, only the length of time that emissions must be reflected in the GHG inventory. The 2020 cut-off for SBTN Land's no-conversion target acts independently of this GHG accounting guidance and provides a cut-off date for conversion of natural ecosystems aligned with the (draft) Post 2020 Global Biodiversity Framework.

#### d. How to consult the SBTN Natural Lands Map

### How to use the map to calculate conversion of natural ecosystems after 2020

This section provides guidance on how a company can consult the map to calculate conversion of natural ecosystems based on direct measurements or statistical calculation of conversion. There are different prerequisites and associated pathways for companies at different stages of supply chains.

#### Producers and project site owners and operators

Producers and project site owners/operators are required to collect data (as per section ii, "Data requirements to set Land targets") on their production units and recent conversion occurring after the 2020 baseline year.

With the data collected, companies can overlap the spatial data displaying recent conversion with the map. The map will allow a company to identify whether the conversion that occurred is of natural ecosystems or other non-natural land.

The conversion of natural ecosystems that has occurred must be disclosed to SBTN and transparently reported via CDP Forests (as best practice) or following Global Reporting Initiative requirements.

All conversion of natural ecosystems that has happened after 2020 must be remediated based on forthcoming remediation guidance.

### Sourcing from producers or from first point of aggregation

Companies who are sourcing commodities and products driving conversion from producers or from the first point of aggregation (Annex 1b) are required to collect data (as per section ii, "Data requirements to set Land targets") on production units or sourcing areas. When accounting directly for conversion through a production unit's spatial data, companies can consult the map following the same procedure used by producers.

Companies using data on sourcing areas must follow the accounting guidance for estimating the area converted using statistical LUC methods.

For a given sourcing area, data on conversion must be retrieved. All conversion must be assessed through the map to understand the hectares of natural ecosystems converted. Allocation methods presented in the accounting guidance must be used to allocate responsibility of conversion to a given company.

### Sourcing from downstream the first point of aggregation

Companies who are sourcing commodities or products driving conversion downstream from the first point of aggregation are required to collect data (as per section ii, "Data requirements to set Land targets"). For volumes traceable to production units, companies can consult the map using the same procedure defined for producers. For volumes traceable to sourcing areas, companies can consult the map following the same procedure used by producers.

For volumes that are not yet traceable and/or highly transformed, companies cannot use the map to assess and quantify conversion of natural ecosystems. In this case, companies are asked to collect data on the volumes purchased of all commodities and products containing them and disclose them following best practices in disclosure (section 1.4).

### **ANNEX 2: Land Footprint Reduction**

a. The relative merit of absolute versus intensity approaches and justification for SBTN Land's approach for version 0.3

This section provides information on the scientific basis of the absolute and intensity Land Footprint Reduction target options and explores the benefits and challenges of each approach.

### The Science Based Targets initiative's (SBTi) approach

SBTi allocates responsibility for climate mitigation based on convergence or contraction approaches (see Figure 13). For the convergence approach, all companies in a given sector reduce their emissions intensity to a common value by a given year as dictated by a global temperature pathway. For example, power sector companies reduce their emissions intensity per kWh produced to the same value. For the contraction approach, all companies reduce their absolute or economic intensity emissions at the same rate, regardless of baseline performance. For example, the power companies may each reduce their emissions intensity by a common percentage but arrive at different absolute values..<sup>119</sup>

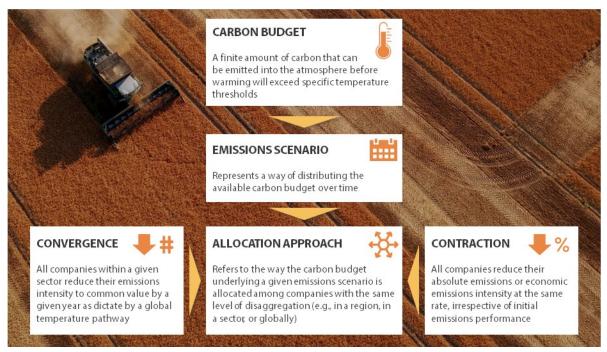


Figure 9: SBTi's allocation approaches (adapted from SBTi)

Source for the figure: https://sciencebasedtargets.org/resources/files/foundations-of-SBT-setting.pdf

## Absolute contraction approach for Land Footprint Reduction

Applying this concept to Land Footprint Reduction, all companies reduce their agricultural land footprint at the same rate (determined by the global IPCC target for agricultural footprint reduction), regardless of sector baseline performance (see Figure 10).

 $<sup>^{119}\,</sup>https://science based targets.org/resources/files/foundations-of-SBT-setting.pdf$ 

Global land use Finite base of ice-free land on the planet (roughly 13 billion hectares), distributed between production areas (e.g., agriculture, forestry), conservation areas and natural ecosystems, the built environment and other lands. Agriculture's global land footprint was 4.7 billion hectares in 2020.

Global land footprint reduction scenario

Reduction in agricultural production areas of 500 million hectares (10.6%) by 2050 relative to a 2020 base year, based SSP1 scenario in the IPCC's Special Report on Global Warming of 1.5C (2018), to allow for regeneration of natural ecosystems to achieve global nature and climate goals.

Company land footprint reduction target

The 500 million hectares of global Land Footprint Reduction is allocated equally among large land-intensive companies, translating to a 10.6% decrease in land occupation by 2050 relative to a 2020 base year, or a 0.35% annual linear reduction in land footprint. By 2030, companies would be required to reduce agricultural land footprint by 3.5%, relative to a 2020 base year.

Figure 10: SBTN Method for Absolute Land Footprint Reduction

Companies setting absolute land footprint reduction targets would reduce their absolute land footprint at a linear rate of 0.35% per year, or by 3.5% by 2030, from a 2020 base year, and by 10.6% by 2050 from a 2020 base year. This method is a simple, straightforward approach to set and track progress toward targets that is applicable to the agriculture sector. Table 20 summarizes the inputs and outputs of the method.

Table 20: Characteristics of the absolute reduction approach

Method	Company Input	Method Output
Absolute Reduction	<ul> <li>Base year</li> <li>Target year</li> <li>Base year agricultural land occupation ("land footprint" or "terrestrial ecosystem use"), disaggregated by direct operations versus upstream impacts (SBTN Step 1 output)</li> </ul>	Overall reduction in the agricultural land footprint of the company by the target year, relative to the base year, using a rate of 0.35% annual linear reduction

#### Intensity contraction approach for Land Footprint Reduction

SBTi also includes an intensity contraction approach where companies in a given sector reduce their emissions intensity by a common percentage by a given year. 120

With global food demand projected to grow by 45% between 2017 and 2050 (Searchinger et al., 2021), it follows that if productivity in terms of food produced per hectare were also to grow at this rate (a 1.4% annual linear rate), no further agricultural land expansion would be needed to meet projected demand. When these productivity increases are coupled with changes to consumption (e.g., reduced food loss and waste, shifts to healthy and sustainable diets), it would free up an amount of land greater than the 500 Mha goal of global agricultural land footprint reduction in the SSP1 scenario in the IPCC's Special Report on Global Warming of 1.5°C. 121

In a similar vein, the Food and Land Use Coalition (2019)'s "Better Futures" scenario also exceeds this global 500 Mha agricultural land footprint reduction goal, and includes annual linear productivity growth of 1.1%, along with demand-side measures...<sup>122</sup>

To be precautionary and ambitious, SBTN Land proposes that the land footprint intensity reduction method is based on the higher productivity growth (1.4% annual linear rate; 45% growth between 2017 and 2050). This level of productivity growth also corresponds to roughly a 1% reduction in land occupation per kg of agricultural products

 $<sup>^{120}</sup>$  https://sciencebasedtargets.org/resources/files/foundations-of-SBT-setting.pdf  $^{121}$  http://www.sustainablefoodfuture.org.

<sup>122</sup> https://www.foodandlandusecoalition.org/wp-content/uploads/2019/09/FOLU-GrowingBetter-GlobalReport.pdf

produced per year.  $^{123}$  Table 21 summarizes the inputs and outputs of this intensity reduction (contraction) method.  $^{124}$ 

Table 21: Characteristics of the intensity reduction approach

Method	Company Input	Method Output
Intensity Reduction	<ul> <li>Base year</li> <li>Target year</li> <li>Base year agricultural land footprint, disaggregated by direct operations versus upstream impacts (Step 1 output)</li> <li>Activity level in the base year (e.g., amount of agricultural products produced or purchased)</li> <li>Projected change in activity by target year</li> </ul>	A reduction in the agricultural land footprint of the company by the target year per kg of agricultural products, relative to the base year, using a rate of 1% annual linear reduction, and its translation to absolute change in land footprint

For this version of Land targets, SBTN has chosen weight (tonnes or kilograms) of agricultural products produced as the denominator (i.e., how the "unit" of food or agricultural product is expressed) for intensity targets. However, there are other potential denominators that could be considered for future target-setting methods, drawn from food and agriculture LCA studies. The benefits and challenges of different denominator options are articulated in Table 22 below. SBTN recognizes that a nutritional quality denominator would be preferable to the weight of agricultural products produced; however, there is no universally accepted metric that captures overall nutritional quality. This is an area for further research.

Table 22: Considerations for choosing denominator for intensity target

Denominator	Benefits	Challenges
Weight (e.g., kg or t)	Relatively easy to measure and communicate	Does not capture food functionality or nutrition; incentivizes commodities high in water content, including land- intensive ones (e.g., milk)
Spend or sales (e.g., US\$)	Most businesses already measure this, easy to communicate	Commodity prices fluctuate which can hide true trends in land footprint intensity, it is therefore less accurate as land footprint indicator
Kilocalories	Moderately easy to measure with conversion ratios from weight; covers all foods	Does not describe nutrition more broadly than energy content; incentivizes energy-dense commodities, including nutrient-poor ones (e.g., sugar, vegetable oils)
Protein	Moderately easy to measure with conversion ratios from weight; covers all land-intensive foods	Does not describe nutrition more broadly than protein content; is not meaningful for protein-poor foods and can disincentivize some healthy ones (e.g., vegetables)
Combined nutrient quality metric or index	Potentially most meaningful in terms of balancing resource use with health and nutrition	Most complex to measure and communicate; lack of consensus about which metric or index is most appropriate to use

(Adapted from FAO (2021), Table 10)

#### Pros and cons of absolute versus intensity land footprint reduction targets

Absolute and intensity targets each have advantages and disadvantages, which are shown in Table 23. For both sets of targets, there is a risk that they incentivize unsustainable agricultural intensification or incentivize consumer companies to shift away from lower-yielding smallholder farmers if not appropriately balanced with social and environmental safeguards (see Annex 2b below).

80

<sup>123</sup> This is because a 45% growth in productivity per hectare corresponds to a 31% reduction in land occupation per unit of food (1 / 1.45 = 0.69), which over a period of 33 years is roughly a 1% reduction in land occupation per unit of food per year.

<sup>&</sup>lt;sup>124</sup> Because yields of different foods vary so widely (both between food types and across countries and regions), a "convergence" land occupation intensity reduction approach would be very complex to design.

<sup>125</sup> https://www.fao.org/documents/card/en/c/cb8054en/

Given the benefits and challenges with both approaches, for this version of Land targets, SBTN has left open the option for companies to set either type of target. In general, absolute targets are recommended for large consumer companies such as retailers given that they have greater ability to reduce land footprint through demand-side measures such as shifting their portfolios to less-land-intensive products.

Table 23: Considerations regarding absolute vs. intensity targets for land footprint reduction

Aspect	Absolute target	Intensity target
Simplicity	Simpler to calculate and communicate	Can be more complex to calculate and communicate. If targets are differentiated by geography or commodity in future versions, it would increase complexity, but could also introduce clarity about where there are yield gaps and sustainable intensification opportunities.
Link to global 500 Mha land footprint reduction goal	Clear link; company can say they are reducing land pressures in line with global goal.	Needs additional step to convert into absolute target and link to global goal.
Leakage risks	A company could hit an absolute target by reducing agricultural production; if not made up in efficiency elsewhere then other actors' agricultural land footprints could expand	A company could hit an intensity target even while their absolute land footprint continues to increase
Equity	Bias toward large producers and purchasers; unfair for small landowners; unfair for small companies producing less-land-intensive products (similar to SBTi for absolute GHG emissions)	Can accommodate both large and small producers and purchasers; could be more appropriate for companies based in Global South
Link to business growth projections	No link; no guarantee that company will be "doing its fair share" of contribution to global productivity growth; targets can be met for wrong reason (business failure)	Company "does its fair share" of contribution to global productivity growth, regardless of its size and projected business growth
Risk of unintended consequences for nature (note: risk mitigated in version 0.3 through the No Conversion of Natural Ecosystems and Landscape Engagement targets)	Could incentivize unsustainable agricultural intensification; safeguards needed (company must also set SBTi FLAG climate and SBTN water targets; future SBTN land targets could include soil health); could disincentivize forms of agriculture that are lower yielding but have lower local environmental impacts	Could incentivize unsustainable agricultural intensification; safeguards needed (company must also set SBTi FLAG climate and SBTN water targets; future SBTN land targets could include soil health); could disincentivize forms of agriculture that are lower yielding but have lower local environmental impacts

#### Managing trade-offs and unintended consequences through response option planning and social safeguards

Global models indicate that agricultural land footprint reduction of the scale required is possible through a combination of sustainable crop and livestock productivity gains where there are yield gaps, reduced food loss and waste across value chains, more circular use of natural resources, and—in high-income countries—shifts toward healthier, more sustainable, and less-land-intensive diets.

Critically, all of these levers are needed to avoid unintended consequences and to manage potential trade-offs between nature, climate, and sustainable development goals. There is the risk that efforts to take agricultural land out of production could put local (or even global) food security at risk if not balanced with productivity gains and demand-side measures such as dietary shifts and reducing food loss and waste across value chains.

Land footprint reduction could also lead to unsustainable forms of agricultural intensification (such as overuse of fertilizers and chemical inputs) that degrade soil and water resources, emit GHGs unnecessarily, and undermine long-term productivity and resilience. 226 On the other hand, shifting from higher-yielding to lower-yielding agricultural systems to reduce local environmental impacts could increase land-use demands and pressures on natural ecosystems elsewhere—negatively impacting the biodiversity and carbon stocks of those off-farm ecosystems (Box 12). That said, there is evidence that both "technological" and "agroecological" approaches can increase agricultural productivity while reducing environmental impacts and building resilience, and companies should consider the range of options they have to sustainably boost productivity of the commodities they produce or source. 127, 128

<sup>126</sup> https://www.ipcc.ch/srccl/

<sup>127</sup> https://www.mdpi.com/2071-1050/10/6/1760
128 https://www.foodandlandusecoalition.org/wp-content/uploads/2023/01/Aligning-regenerative-agricultural-practices-with-outcomes-to-deliverfor-people-nature-climate-Jan-2023.pdf

The Land Footprint Reduction target seeks to help companies sustainably boost productivity on working lands, so as to reduce the global agricultural land footprint and allow some areas to be restored into natural ecosystems. As it encourages increased efficiency of land use, it is associated with a "land sparing" approach.

An alternative or complementary perspective, "land sharing," seeks to maximize biodiversity, natural processes, and carbon stocks on farms and other working lands (Phalan 2018). 129. In some scenarios, ambitious changes to food consumption patterns (e.g., reduced food waste, dietary changes), pursued with "land sharing" measures, can lead to a reduction in agricultural land use.

A balance between the two perspectives is needed. On the one hand, high-yield farming can be unsustainable and degrade soil and water resources, undermining long-term productivity and resilience (IPCC 2019). 130. On the other hand, if boosting on-farm biodiversity and carbon stocks lowers agricultural productivity, overall land requirements for food production can increase, increasing pressure to convert natural ecosystems elsewhere. This latter point is likely why the Global Biodiversity Framework acknowledges the need for sustainable forms of agricultural intensification.

While setting a Land Footprint Reduction target acknowledges the need to spare land for nature while meeting humanity's need for food, the three SBTN Land targets work together to help companies find the appropriate balance of "land sparing" and "land sharing" approaches—along with changes to food consumption patterns—that collectively avoid further ecosystem conversion, reduce agricultural land use while feeding more people, and improve ecological integrity on working lands and across broader landscapes.

There are also potential unintended social and/or ethical consequences, for example if companies purchasing agricultural products switch their purchasing from lower-yielding farmers—including smallholders who may be highly dependent on revenue from a single company to support their livelihoods—toward higher-yielding farmers. Intensification of animal agriculture systems can also lead to worsening of animal health and welfare, high antibiotic use, and increased risk of zoonotic disease..<sup>131</sup> Similarly, certain agricultural systems such as extensive ruminant livestock systems in arid lands are not well suited to land footprint reduction measures given their importance for food security and local livelihoods.

Given the potential for unintended consequences, SBTN provides additional guidance on the types of response options companies can focus on in their delivery of the Land Footprint Reduction target; it also highlights some social and environmental safeguards that *should* be considered in their implementation.

### Response options for managing trade-offs and unintended consequences

There is no one correct approach to agricultural production across the nearly 5 billion hectares of global agricultural land: companies should plan response options thoughtfully. Sustainable agricultural intensification—in a changing climate—involves a combination of efficiencies in agricultural inputs, including not only land but also freshwater and nutrients. Changes to production practices often involve changes to costs, profitability, and/or labor needs.

Setting multiple SBTN targets (e.g., land, water, climate) for nature should also help companies think through potential trade-offs across response options, and how such trade-offs can be managed.

The SBTN Landscape Engagement target (Target 3) also works to ensure that companies avoid unsustainable forms of agricultural intensification and instead improve the ecological integrity of working lands and surrounding landscapes.

A table of potential response options is provided in Table 24 below (as well as a more comprehensive mapping across the three Land targets in Annex 3), but they are summarized at a high level here:

Increasing yields and production efficiency. Crop and livestock yields vary widely across the globe. Increasing yields and achieving higher crop and livestock productivity—especially where yields are low and yield gaps are high—is necessary to reduce agriculture's land footprint even as global food demand continues to grow, and even as the climate changes. Indeed, increased agricultural productivity is a common assumption across all of the scenarios of reduced agricultural land occupation listed in the modelling studies in Table 1 of the supplementary materials provided for this target. However, these productivity gains need to occur with a broader view toward optimizing use of inputs, managing runoff, safeguarding freshwater and soil resources, improving animal health and welfare, and building resilience. If increased yields are achieved by overuse of fertilizer and agricultural chemicals, or by large-scale irrigation expansion, GHG emissions and water scarcity and/or pollution are likely to increase. Improved soil and water management practices such as agroforestry, especially in low-yielding areas, can increase yields while reducing reliance on chemical inputs. In addition, pairing agricultural improvements with ecosystem protection and/or restoration in the same landscape (via combination with the No Conversion of Natural Ecosystems and Landscape

<sup>129</sup> https://www.mdpi.com/2071-1050/10/6/1760

<sup>130</sup> https://www.ipcc.ch/srccl/

<sup>131</sup> https://www.science.org/doi/10.1126/sciadv.add6681

Engagement targets) will be essential to counteract the "rebound effect" that can occur when increased productivity leads to higher profitability and pressure to clear more land. 132, 133

This category of response options is clearly well aligned with the Global Biodiversity Target 10: "Ensure that areas under agriculture, aquaculture, fisheries and forestry are managed sustainably, in particular through the sustainable use of biodiversity, including through a substantial increase of the application of biodiversity friendly practices, such as sustainable intensification, agroecological and other innovative approaches contributing to the resilience and long-term efficiency and productivity of these production systems and to food security, conserving and restoring biodiversity and maintaining nature's contributions to people, including ecosystem functions and services.". 134

- Reducing loss and waste. Approximately one third of global food production is lost or wasted between the farm and the plate, with the latest estimates being about 13% of food production lost between the farm gate and the processing stage of the supply chain 135 and 17% of food at the retail level is wasted in households, retail, and food service. 136 Rates of loss and waste vary by commodity, region, and supply chain position, with losses "near the farm" generally being higher in lower-income countries, and waste "near the fork" generally being higher in higher-income countries. Reduction of food loss and waste is a popular and necessary response to reduce land requirements of agricultural supply
- **Producing or sourcing foods that are less land intensive.** More than three quarters of agricultural land globally is used to produce meat, dairy, and other animal-based foods, including both pasture land for grazing and cropland for animal feeds. While the majority of global pasture lands cannot grow crops or trees, and while grazing lands can be an important buffer to natural habitats, nearly a billion hectares of pasture land was formerly forest. 137 and cattle pastures represent a leading driver of recent tropical deforestation. 138 In higher-income countries, shifting meat-rich diets toward plant-rich diets can be an effective path to reducing agricultural land footprint. Companies should take a holistic approach when considering these options based on the commodities and places where they operate or source. In addition, if a company sourcing meat or dairy shifts its sourcing to more extensive livestock production systems—for animal welfare or other reasons—they would need to balance this with a reduction in the amount sourced to avoid increasing the associated land footprint.
- Establishing riparian buffer zones, scaling up agroforestry/silvopasture, and restoring lands into natural ecosystems. Taking lands out of direct production and increasing on-farm, set-aside areas can contribute to climate mitigation, water filtration, and soil stabilization on working lands. That said, if yields fall, this response option can lead to leakage of agricultural land occupation elsewhere (and, potentially, other companies' land occupation increasing) given the ongoing growth in global food demand.

Table 24: Response options incentivized by Land Footprint Reduction targets

Response option category	Comment
Avoiding deforestation and conversion of natural habitat and ecosystems	At the global scale, deforestation and conversion of natural habitat and ecosystems cannot be avoided until the area under productive use (e.g., agriculture, forestry, infrastructure, mining) ceases to expand.
Certifying deforestation- and conversion-free sector, supply chains, places, and commodities	Without freezing and reducing agriculture's land footprint, the likelihood of leakage (of deforestation and conversion occurring elsewhere) remains high, even when companies have obtained certifications for their own value chains.
Providing financial, material, or in-kind support to landscape restoration	At the global scale, landscape restoration cannot happen at scale until the area under productive use is reduced.
Improving land management and other practices	Many practices to increase land-use efficiency can be net land management improvements, although productivity and efficiency must be enhanced in ways that safeguard soil, water resources, local and global biodiversity, and

<sup>132</sup> Leclère, D., Obersteiner, M., Barrett, M. et al. Bending the curve of terrestrial biodiversity needs an integrated strategy. Nature 585, 551–556 (2020). https://doi.org/10.1038/s41586-020-2705-y
Phalan BT. What Have We Learned from the Land Sparing-sharing Model? Sustainability. 2018; 10(6):1760. https://doi.org/10.3390/su10061760

<sup>134</sup> https://www.cbd.int/gbf/targets/

<sup>135</sup> FAOSTAT 2023

<sup>136</sup> https://wedocs.unep.org/bitstream/handle/20.500.11822/35280/FoodWaste.pdf

<sup>137</sup> https://www.nature.com/articles/s41586-018-0757-z

<sup>138</sup> https://www.wri.org/research/estimating-role-seven-commodities-agriculture-linked-deforestation-oil-palm-soy-cattle

	natural ecosystems—and in ways that increase rather than undermine resilience.
Increasing material or procedural efficiencies in sourcing and supply chains	Reducing losses and waste across supply chains, improving efficiency of wood harvests and use, and sourcing products that are less-land-intensive (e.g., plant-based foods), can reduce the amount of land needed to meet human demands for land-based products.
Increasing participation in jurisdictional land-use planning	Linking efforts to use working lands more productively and efficiently with efforts to protect and restore nearby lands in landscapes can be a powerful way to incentivize progress against both a No Conversion of Natural Ecosystems target and a Land Footprint Reduction target (for example, public support for agricultural improvement can increase political support for ecosystem protection in high-priority jurisdictions).

Depending on how the response options to reduce a company's agricultural land footprint (and/or land footprint intensity) are implemented, there are potential trade-offs with other response options that must be managed and avoided wherever possible. Setting the full range of version 0.3 SBTN targets for land and water, in addition to climate targets through SBTi FLAG, will help companies strike the correct balance.

Table 25: Potential trade-offs with other response options

Response option category	Comment
	If done poorly, efforts to increase land-use efficiency can create trade-offs with other aspects of land management and environmental protection. For example, overuse of fertilizer leads to water and air pollution and excessive GHG emissions. Large-scale irrigation expansion can deplete scarce freshwater resources and damage aquatic ecosystems. In addition, productivity gains can make farming and forestry more economical and spur new land-clearing.
Improving land management and other practices	Mitigation strategy: Setting not only Land Footprint Reduction targets, but also other v 0.3 Land targets (No Conversion of Natural Ecosystems, Landscape Engagement), as well as climate and water targets, can help companies strike the correct balance. SBTN's Version 1.0 of Land targets will also help ensure that productivity gains that reduce the intensity of agriculture's land footprint do not undermine other land management goals.
Response options linked to SBTN Freshwater methods	See above.
Mitigating sources of environmental pollution	See above.

#### Safeguards for managing trade-offs and unintended consequences

The following social and environmental safeguards <u>should</u> be considered in companies' implementation of Land Footprint Reduction targets:

- 1. Purchasing companies <u>should</u> seek to work with their current suppliers to improve performance over time, rather than just shifting to more-efficient (higher-yielding) suppliers. A strategy of shifting to higher-yielding suppliers carries social risks (potentially harming livelihoods of current suppliers), and/or potentially will not affect global agricultural land demand if other buyers just switch to purchasing from the company's current suppliers.
- 2. Companies <u>should</u> make all efforts to reduce land footprint while ensuring free, prior, and informed consent (FPIC) and respecting the land and human rights of local communities.
- Companies should assess the potential adverse impacts of conversion on the human and land rights of
  affected stakeholders when implementing response options for land footprint reduction and follow SBTN
  guidance on stakeholder engagement. Additional guidance is available through the <u>United Nations General
  comment No. 26 (2022) on Land and Economic, Social and Cultural Rights</u> and the <u>United Nations Guiding
  Principles on Business and Human Rights</u>.

With regard to reporting on safeguards, SBTN Land requires that companies submitting Land Footprint Reduction targets for validation provide the following information:

- 1. A narrative description of their strategy and potential response options for achieving their Land Footprint Reduction target, including the proposed approach to addressing potential risks associated with unsustainable intensification (e.g., focusing on areas with opportunities to sustainably improve agricultural productivity, reducing food loss and waste, shifting toward less land-intensive agricultural products) and unintended social consequences (e.g., prioritizing work with existing suppliers—including smallholders—to improve yields and productivity rather than shifting away to higher-yielding suppliers).
- 2. Companies submitting both Land Footprint Reduction targets and Landscape Engagement targets are required to submit information to the SBTN Target Validation Team that specifies whether and how locations and/or commodities prioritized for Land Footprint Reduction overlap with landscapes selected for the Landscape Engagement target. As noted above, given the fact that companies will not always have ownership rights over any land freed up through the Land Footprint Reduction target, SBTN has not established requirements for companies to restore that land. Instead, the mechanism for driving restoration is through the Landscape Engagement target.

## **ANNEX 3: Mapping of incentivized response options**

In addition to the target-setting process, this guidance will also explore some examples of corporate response options. This is a preliminary effort that anticipates more comprehensive "Step 4: Act" guidance. In this context, response options describe the actions that a company could take to improve the state of nature on land that would likely be reflected in the indicator used to measure progress on its targets.

This section provides a suite of response options that shows actions that companies can implement to make progress toward land targets. Consulting the table below, companies can explore the response options that may have positive contributions toward multiple targets. This framing can be a useful to inform target implementation strategies for the achievement of land and freshwater targets under SBTN and emissions reductions under SBTi FLAG.

These response options are derived from an original list including publications, projects, and initiatives such as:

- IPBES Global Outlook
- IPCC Special Report on Climate Change and Land
- Forest Landscape Restoration assessments using the Restoration Opportunities Assessment Methodology
- The Fashion PACT
- Nature-Based Solutions Benefits Explorer
- World Business Council for Sustainable Development (Forest Production, Processing & Manufacturing, Downstream)
- SBTN Water Hub
- FLAG SBTi.

The response options have been categorized into a Land response typology of corporate response options and finer resolution options. These include land include specific interventions and example actions for companies to take. Table 26 contains 65 consolidated response options classified to the SBTN's AR3T Framework.

The Land response options have been assigned direct, indirect, or unknown designations for SBTs that span the land targets (No Conversion of Natural Ecosystems, Land Footprint Reduction, and Landscape Engagement), SBTi FLAG, and the SBTN Freshwater Targets.

Information from SBTi FLAG guidance was used in assigning these benefits. Synergies across the different targets resulting from individual response options can support robust company strategies with multiple benefits. This analysis demonstrates the potential trade-offs for nature of certain actions. With this matrix of response options companies will be able better evaluate decisions for nature and their business.

These interventions provide a foundation for companies to prioritize actions and places to make a difference for nature on the ground. These projects should include comprehensive actions to meet established targets. The Land Hub seeks to expand on this response option matrix based on future targets and to measure progress on them in Version 2.0 of SBTN's Land target-setting guidance.

Below it is presented a non-exhaustive list of possible response options companies may consider in their efforts to meet the Land SBTs they have set. Many response options have benefits across land, freshwater, and climate targets. These actions are organized according to the ARRRT framework and should be implemented in that order to achieve progress on your targets in the most efficient way according to what nature needs.

These response options should be put together and packaged into an action plan that directly addresses your companies impacts on nature and how best to reach your company specific targets. This list will be expanded over time to align with the latest targets, science, tools, and data collect

Table 26: Mapping of incentivized response options

	Direct	Indirect	Unknown				
No Conversion of Natural Ecosystems	Land Footprint Reduction	Landscape Engagement	Freshwater Quantity	Freshwater Quality	SBTi Climate FLAG	Response Option	ARRRT classification Avoid, Reduce, Regenerate, Restore, Transform
						Avoid pollution, effluents, and runoff, including acidification	Avoid
						Avoid illegal logging through monitoring/patrolling and regulating forest use of all timber and non-timber products	Avoid
						Manage invasive alien species (IAS)/species encroachment through practice and multiple policy instruments (e.g. monitor silvicultural interventions, remove aggressive Indigenous species, remove invasives)	Avoid
						Achieve zero conversion of natural lands in direct operations and supply chains	Avoid
						Protect Critical Natural Habitat and areas of High Conservation Value	Avoid
						Commodity production is not implemented on newly converted natural ecosystems or Core Natural Lands (especially avoid global and regional land conversion-driving commodities in Annex 1a)	Avoid
						New operations, landfills, or recycling facilities are not implemented in or adjacent to newly converted natural ecosystems or Core Natural Lands	Avoid
						Avoid persistent organic pollutants and chemicals with demonstrated negative impacts on biodiversity including harmful chemicals and hazardous substances	Avoid
						Support reduced impact logging (RIL) with different techniques	Reduce
						Reduce impact through conservation-agriculture practices	Reduce
						Increase food productivity and close the gap between actual and potential yield (e.g. shade-cover system, forage improvement, improve technology and tools)	Reduce
						Use land, fertilizers, and pesticides more efficiently in agriculture (e.g. minimize use of chemical-based pesticides and fertilizers)	Reduce
						Reduce agricultural land footprint in direct operations and supply chains	Reduce
						Improve sustainable forest management (e.g. enrichment planting, acahuales, diversified vertical forest structure and age composition, seasonal planning, continuous cover forestry, high-stumps, retention trees, maintenance of decaying wood, silviculture, social forestry, sustainable woodlands, mature forest, natural forest, secondary forest, improved woodlots)	Reduce
						Improve cropland management (e.g. brush control, crop residue management, contouring, cover crops, ground cover management, improved fallow, re-vegetation)	Reduce
						Improve grazing land management (e.g. tree range plantings, prescribed grazing)	Reduce
						Improve livestock management (e.g. agropastoral, agro-silvopastoral, silvopasture, natural pasture, perennial pastures and grains, silvopasture intensification, alterative feed)	Reduce

Table 26: Mapping of incentivized response options

	Direct	Indirect	Unknown				
No Conversion of Natural Ecosystems	Land Footprint Reduction	Landscape Engagement	Freshwater Quantity	Freshwater Quality	SBTi Climate FLAG	Response Option	ARRRT classification Avoid, Reduce, Regenerate, Restore, Transform
						Reduce disturbances (e.g., light, noise, vibration) from operations on surrounding environment (e.g., installation of silencers)	Reduce
						Monitor risks in regions of resource extraction and minimize resource exploitation of over extracted, threatened, or CITES listed species	Reduce
						Reduce off-site impacts of food and nonfood production (e.g. consolidate shipments and suppliers, ensure proper waste disposal, safe disposal of hazardous waste, food storage transformation)	Reduce
						Improve distribution and transport (e.g. localizing food systems, optimizing road network to avoid pressures on Core Natural Lands)	Reduce
						Reduce food waste (post-harvest, along production and supply chains, customer, and retailer levels)	Reduce
						Implement water-efficient agricultural practices (e.g. minimize use of water-intensive species in water stressed areas, reduce water use in nurseries, upgraded irrigation system, rainwater harvesting, contour farming, terracing, managed drainage, protect groundwater and surface water, reestablish hydrologic connection)	Reduce
						Implement fire management practices (e.g., prescribed burns)	Reduce
						Reduce soil erosion through sustainable practices (e.g. plant vegetation buffers, conservation tillage, no-till, strip tillage, progressive or radical terraces)	Reduce
						Implement agroforestry (e.g. rainfed, cereal-dominated, hinterland, shade-grown coffee, flood plain, improved Milpa, irrigation, perennial crops with trees, Quesungual system, staple grains alley farming)	Reduce
						Prevent/reduce soil compaction and/or salinization	Reduce
						Avoid establishing new water-intensive operations in water stressed areas. Protect, create, restore and reduce conversion of watersheds and coastal wetlands for habitat conservation, clean water supply and stormwater control (e.g. coastal green belt)	Avoid & Restore
						Avoid conversion and implement restoration of peatlands	Avoid & Restore
						Promote, implement, and improve agricultural certification schemes including organic agriculture (e.g. RTRS, RSPO, organic cotton standards)	Reduce & Transform
						Promote and improve forest certification schemes (e.g. FSC, deforestation and conversion free; sector, supply chains, places and commodities)	Reduce &Transform
						Encourage and invest in a circular economy (e.g., paper sludge for bioenergy and fertilizer producers, paper fibers and fillers for the brick industry)	Reduce & Transform
						Increase soil organic carbon content (e.g. organic matter input through harvesting residues, biochar)	Regenerate

Table 26: Mapping of incentivized response options

	Direct	Indirect	Unknown				
No Conversion of Natural Ecosystems	Land Footprint Reduction	Landscape Engagement	Freshwater Quantity	Freshwater Quality	SBTi Climate FLAG	Response Option	ARRRT classification Avoid, Reduce, Regenerate, Restore, Transform
						Expand and enhance sustainable intensification on agricultural lands (e.g. mixed croplivestock production models)	Regenerate
						Improve soil health (e.g. stabilize substrates, soil conservation, rice straw management, fertility management, mulching)	Regenerate
						Regenerate existing plantations with sustainable practices (e.g. annual crops, agroforests, commercial trees, bamboo, enrichment strips, open field, renewal coffee, perennial crops and trees, extended rotation system, and timber outside of livestock areas)	Regenerate
						Improve ecological productivity in working lands in line with landscape scale objectives and stakeholder needs (e.g. ecological agriculture, silvopasture, agroforestry, boarder plantings, ecological corridors)	Regenerate
						Switch emphasis of food production towards enhancing working lands (e.g. organic agriculture, sustainable production, sustainable rate of harvest, regenerative agriculture)	Regenerate
						Ecosystem and/or landscape restoration (e.g. natural regeneration, habitat fragmentation, native vegetation, pollinator habitat)	Restore
						Restoration of biodiversity and ecosystem conservation (e.g. protective forests, trees along roads, buffer zones, wildlife corridors)	Restore
						Engage in forest landscape restoration	Restore
						Restore and establish riparian buffers (e.g. streamside management, buffer zones, floodplain habitats)	Restore
						Restore wetlands (rivers, lakes, floodplains, coastal areas, and others)	Restore
						Support the ecological restoration of deforested and degraded land	Restore
						Stewardship for the provision of multiple benefits	Transform
						Reward sustainable land management practices	Transform
						Leverage supply chains to transform productive systems in line with science-based targets for nature	Transform
						Champion nature positive policies	Transform
						Implement practices using a place-based project as part of a jurisdictional approach	Transform
						Reform subsidy systems	Transform
						Advocate for integrated production systems, inter-sectoral coordination and cooperation	Transform

Table 26: Mapping of incentivized response options

	Direct	Indirect	Unknown				
No Conversion of Natural Ecosystems	Land Footprint Reduction	Landscape Engagement	Freshwater Quantity	Freshwater Quality	SBTi Climate FLAG	Response Option	ARRRT classification Avoid, Reduce, Regenerate, Restore, Transform
						Establish land-use zoning, community mapping, spatial and environmental integrated landscape planning, decentralization and co-management of land resources	Transform
						Establish community forests and gardens	Transform
						Implement actions aimed at improving access to markets for inputs, outputs, and financial services	Transform
						Participate in agricultural conservation easement programs	Transform
						Advocate for and implement risk sharing and transfer mechanisms	Transform
						Support local community rights and social safeguards (e.g. collective action pathways, respect of customary land tenure, access and ownership, and/or social protection and adaptive safety nets)	Transform
						Adopt weather and health insurance	Transform
						Improve policies relating to Payments for Ecosystem Services and Reducing Emissions from Deforestation and Degradation, esp. to encourage multifunctional land management (e.g. payment for enrichment plantings)	Transform
						Introduce environmental incentive structures (e.g. provide financial material or in-kind support for landscape restoration)	Transform
						Develop and apply methods that measure farm output in terms that are more than just yield per area, but include nutritional value and wider values in terms of both costs to the environment and society and benefits of a healthy landscape	Transform
						Encourage dietary transformations (towards plant-based, whole-food diets)	Transform

This is a non-exhaustive list of possible response options companies may consider in their efforts to meet the Land SBTs they have set. Many response options have benefits across land, freshwater, and climate targets. These actions are organized according to the ARRRT framework and should be implemented in that order to achieve progress on your targets in the most efficient way according to what nature needs. These response options should be put together and packaged into an action plan that directly addresses your company's impacts on nature and how best to reach your company-specific targets. This list will be expanded over time to align with the latest targets, science, tools, and data collected.

# SCIENCE BASED TARGETS FOR LAND VERSION 0.3 2023



LAND



